21-50

		Site #	Bk-29
000	1	of 4	Pages

KENTUCKY HISTORIC RESOURCES INVENTORY

1.	Name of Site: Rock Spring Warehouse	16.	Date: mid 19th century	1	3
2.	Prehistoric Site Building X Object	17	Style:	1	
3.	Historic Site Structure Other Location:	17.	Industrial/Vernacular]	2
	N. side KY 8, 6/10 mi. E of 1159 al Wellsburg	18.	Architect/Builder:		
4.	ADD/County: Buffalo Trace/Bracken [012]	19.	No.of Stories: 3 plus		D
5.		20.	Original Floor Plan: N.A.	1	
6.	Other Names: The Grange		Single Pile Double Pile Roof Form & Original Material: Gable	N.A.	X
7.	Owners Name: Bill Hay Owners Address:	23.	Structural Material: Stone/Frame	[1	B/D
٥.	103 East Fourth Street Augusta, KY 41002		Exterior Finish: Stone Weatherboard	1	S W
9.			Foundation Material:		
10.	Status & Date: Nat.Landmark Nat.Register KY Survey Local Landmark		Major Alterations: Moved Wall Treat. Additions None		
11	Landmark Cert. HABS/HAER N.R.Group	27.	Outbuildings: None	1	
i.	District Name [] Mult.Resource Area []	28.	Original Use: Whiskey Warehouse]	G
12	Thematic Name Early Stone Buildings [] Historical Theme:	29.	Present Use: Barn		
14.	Primary: Architecture [C] Secondary: Distilling Industry [N]	30.	Condition:	1	В
	Other: []	31.	Endangered	Yes	y
13.	Statement of Significance: The largest and 1 of 4 remaining early stone distillery warehouses in Kentucky. Part of early long flourishing trade.	31.	Attach Photos Roll: Stone 26 Photo Nos: 20 - (slides also)	- 26	
14.	History:				

Built as a warehouse for Rock Spring Distillery in mid 19th century, when distilling was an important industry in Mason County.

33. Prepared by: Carolyn M. Wooley

34. Organization: Kentucky Heritage Council

35. Date:

April 1984

^{15.} Source of Historical Information:

		Site	#	Bk-29
Page	2	of _	4	Pages

KENTUCKY HISTORIC RESOURCES INVENTORY

36.	UTM	Point of	Primary	Building:		37. USGS Quadrant: Julity Chio		G.I.S. Mod. [] Coordinate Accuracy []
40.	UTM A.	Points o 16/7529	20/42950	30 0		16/752480/4294830	Е.	16/752480/4295180
	В.	16/7529).	16/752500/4294950	F.	
41.	Tot	al Acreag	e in Pre	sent Proper	cty	ca. 87 acres Acreage In	ncluded	in Nominated Boundary:

43. Site Plan and Boundary Description and Justification:

Attached

44. Description and House Plan:

Dry stone and frame building 38 X 112, built as a whiskey warehouse. First floor is lime-stone, tooled, laid in broken courses. East side has two windows, two doors, south end one door, west side three windows, one door, north end one doorway; all doors except south end are double doors. Second and third floors are timber framed and sheathed in weather-board (which has been covered with vertical barn siding on the west and south sides).

Massive framing system (see drawing) consists of single row of huge timber piers on first floor supporting summer beam (photo #). Second floor beams are fitted into the summer at each pier, every 12 feet, with second floor joists morised into the summer between the beams. On the second floor there is a center aisle, and piers supporting the third floor rest on the second floor beams. These support cross beams at the eave line and the roof system.

Inside of building is whitewashed, and now used as a tobacco barn.

The Rock Spring distillery was located where the present road is now. Warehouse had direct access to the Ohio River bank until railroad was built between it and the river. Railroad right-of-way stakes abutt warehouse.

JUN 6 22

KENTUCKY HISTORIC RESOURCE INVENTORY SUPPLEMENT BOUNDARY AND LOCATION INFORMATION

.T.M. Co	ordinates - Li 752920	st multiple UTM	D. <u>/6</u>	752500	4294950
		4294 810		152 480	4295 180
. 16	752 480	4294830			
erbal Bo	oundary Descrip	he a 13.C.	Acreage _	la 31 acr	u

Sketch of Site Plan (Showing outbuildings, structures, landscape features and the site boundary as described above.)

Chic Roor

A

Ria January

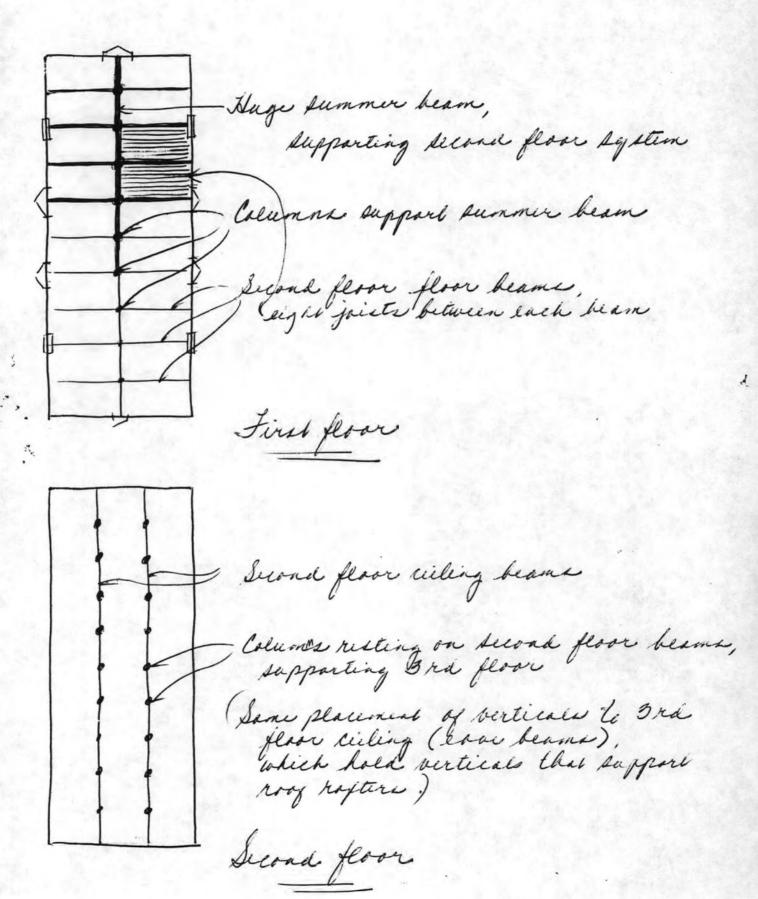
Litter Americana

Lai 18335 Louis

B

Official Courthouse Property Reference:

JUN 6 1305



WASO Form - 177 ("R" June 1984)

☐ dates

boundary selection

UNITED STATES DEPARTMENT OF THE INTERIOR NATIONAL PARK SERVICE

NATIONAL REGISTER OF HISTORIC PLACES EVALUATION/RETURN SHEET

Rock Spring Warel	nouse (Early Stone	Buildings				
of Kentucky TR)			Substantive	Warrian		
Bracken County					JUN	6 1985
KENTUCKY				Working No.		
				Fed. Reg. Date Date Due:	7/4/85	7/2//85
				Action:	_ACCEPT	17-1700
resubmission				10 10 10 10 10 10 10 10 10 10 10 10 10 1	RETURN	7-21-85
nomination by person	on or local government				REJECT_	The Residence of the Second
owner objection				Federal Agend		
☐ appeal	()					
Substantive Review:	sample [request	appeal	□NI	R decision	
Reviewer's comments:			1		- 1	
Boundary	es include r	un of 18	825 BOUSE	2.	0	
hit the	e is no meno	ron of it	in	Recom./Criter	ria Ker	rum
au into	- What is	its empo	stance ?	Reviewer	TSthla	gel
ascription	n i oblanto	45 6190	ga ag	Discipline_	non His	7
as histo	ue site, us	archeor	ogical	Date	1/13	
(hitoria)	site? The	Same que	estrons	see cor	ntinuation sh	eet
Nomination returned for		tions cited below ons discussed below	copply to	distille	entron	hough at
		one divodiced bolon	Wast th	at 6 mi	enicons	La Pri
1. Name			descrip.	tron sta	terrest	- canificana
2. Location			Note a	listilling 1	naustr	y 1 6 7101
3. Classification	2.4	7 7	accun	ented i	in Jon	~
Category	Ownership Public Acquisition		Status Accessible	Presi	ent Use	
4. Owner of Property				WEST & THE	- 17	
5. Location of Legal Des	scription			- 178	100	
6. Representation in Exi	sting Surveys			AT 12 W.	> 1 5	
Has this property been de	etermined eligible?	☐ yes ☐ n	0			
7. Description	3 - 4 - 7 - 9				1 19	
Condition		Check one		Chec	ok one	
excellent	deteriorated	unalte		1000	original site	
good	ruins	altere	d		moved da	te
fair	unexposed					
Describe the present and	original (if known) phys	ical appearance				
summary paragraph						
completeness						
clarity						
☐ alterations/integrity						

8. Significance	
Period Areas of Significance—Check and justify below	
Specific dates Statement of Significance (in one paragraph)	file in blank
summary paragraph completeness clarity applicable criteria justification of areas checked relating significance to the resource context relationship of integrity to significance justification of exception other	Control Saucence Since stop 10 Control 10
9. Major Bibliographical References	
10. Geographical Data	
Acreage of nominated property Quadrangle name UTM References	
Verbal boundary description and justification See Over	
11. Form Prepared By	
12. State Historic Preservation Officer Certification The evaluated significance of this property within the state is: nationalstatelocal State Historic Preservation Officer signature	
title date	
13. Other	
☐ Maps ☐ Photographs ☐ Other	
Questions concerning this nomination may be directed to	
Signed Cause & Shull Date	7-21-85 Phone:

KENTUCKY HISTORIC RESOURCES Individual Inventory Form

Resource #	BK-29
Bracken	County

Name of Resource: Rock Spring Warehouse		16.	Date: Original Building	mid-19th C	entury	17
Original Owner:			Addition	A Marie and Marie		1
Rock Spring Distillery 3. Other Names: The Grange		17.	Style: Industria	1 Vernacul	ar	[80]
4. Prehistoric Site Building X Object Historic Site Structure Other		18.	Architect/Builder:	Known		
5. Location: north side of Kentucky 8,		19.		ree plus		[3+
6/10 mile east of 1159 at Wellsbur	rg	20.	Original Floor Plan:			[NA
6. Owner's Name:		21.	Single Pile Do	uble Pile	N.A	
Bill Hay	[P]		Roof Form & Materi Gabl	al: O	riginal riginal	
7. Owner's Address: 103 East Fourth Street		23.	Structural Material: frame a			1 5
Augusta, Kentucky 41002 8. Evaluation:	[G]	24.	Exterior Material: weatherboard	C4		1 5
9. Recognition & Date: Nat.Landmark Local Landmark		25.	Foundation Material			1 5
Nat.Register HABS/HAER Highway Marker KY Inventory KY Landmark Certificate		26.	Major Alterations: Moved/Rebuilt Additions	None Other		X
10. N.R.Status & Date:		27.	Special Features:			
11. N.R.Group:		_	Huge Framing	System		
District Name: Mult.Resource Area:		28.	Outbuildings:	None		0
Thematic Name: Early Stone Buildin	g[]	29.	Original Function:	larehouse		r02H
12. Historical Theme:	1 020 1	20		arenouse	_	Locus
Primary: Architecture Secondary: Distilling	[030] [16D]		Present Use:	Barn		[09F
Other: 13. Statement of Significance:	1 1		Condition:	Good		[G
Good example of dry-stone masonry us	ed in	32.	Endangered:		Yes No	X
19th century at location where build needs to withstand flooding. This i largest and one of several remaining warehouses in Kentucky.	s the	33.	Attach Photos: Roll: 26 Photo No	s:20-26 No. 0	of Slide	es: X
14. History:	- 1					
Built as a warehouse for Rock Spring Distillery in mid-19th century, when distilling was an important industry	N .					

in Bracken County.

34.	Prepared by:	Carolyn	Murray-Wooley
35.	Organization:	Kentucky	Heritage Council
36.	Date:		1984
37.	New Survey	χ	Resurvey

^{15.} Source of historical information and/or contact person: Owner

KENTUCKY HISTORIC RESOURCES Individual Inventory Form

Resource # BK-29

		Indi	vidual inventor	y Form		Kesource # _	JIL 2.	-
38.	UTM Point of Primary Building: Quadrant: Felicity	Zone	Easting 7 5 2 5 9 0	Northing 4 2 9 4 8 6 0	39. 40.	G.I.S. Mod. Coordi.Accuracy	1]
41.	UTM Points of Boundary (for N.	R. eligibl	e sites only):				1	
	A. $\frac{1}{1}\frac{6}{6}$ $\frac{7}{7}\frac{5}{5}\frac{2}{2}\frac{7}{6}\frac{3}{8}\frac{0}{0}$ $\frac{4}{4}\frac{2}{2}\frac{9}{9}\frac{5}{4}\frac{1}{8}$ C. $\frac{1}{1}\frac{6}{6}$ $\frac{7}{7}\frac{5}{2}\frac{2}{4}\frac{4}{8}\frac{0}{0}$ $\frac{4}{4}\frac{2}{2}\frac{9}{9}\frac{4}{4}\frac{8}{8}$	$\begin{array}{c} 0 & 0 \\ \frac{2}{2} & 0 \\ \hline 3 & 0 \end{array}$	D. E. F.		0 0 4	4 2 9 4 9 5 0 4 2 9 5 1 8 0		
42.	Total Acreage in Present Proper	ty: ca.87	acres. Acres	ge included in pr	opose	ed N.R. boundary:	19 ac	eres
44.	Site Plan (and boundary description	ion and ju	stification for	N.R. sites				
				_	1			
	13	-	an an	is Rener	`.			
1	}}		_	OR.				
Λ	//		~	- ree				
1	{ { }							
1	3		/					
1	B							
14	_ 1			0'4		D C D F	a ab	
1	3			B - C is wi	th K	A - B - C - D - E a entucky 8, D - 1	E is	with
1	F			the branch,	and	E - A is with t	he ri	iver
	5 1 3	Ra	ilroad			s warehouse, ho	use	site
	3 27			and lane to r				
	1 3 3			1 con	truk	uting buildes	9	
_	1 1						,	
		\ /	4/0					
	***	1	They 8					

45. Description and House Plan:

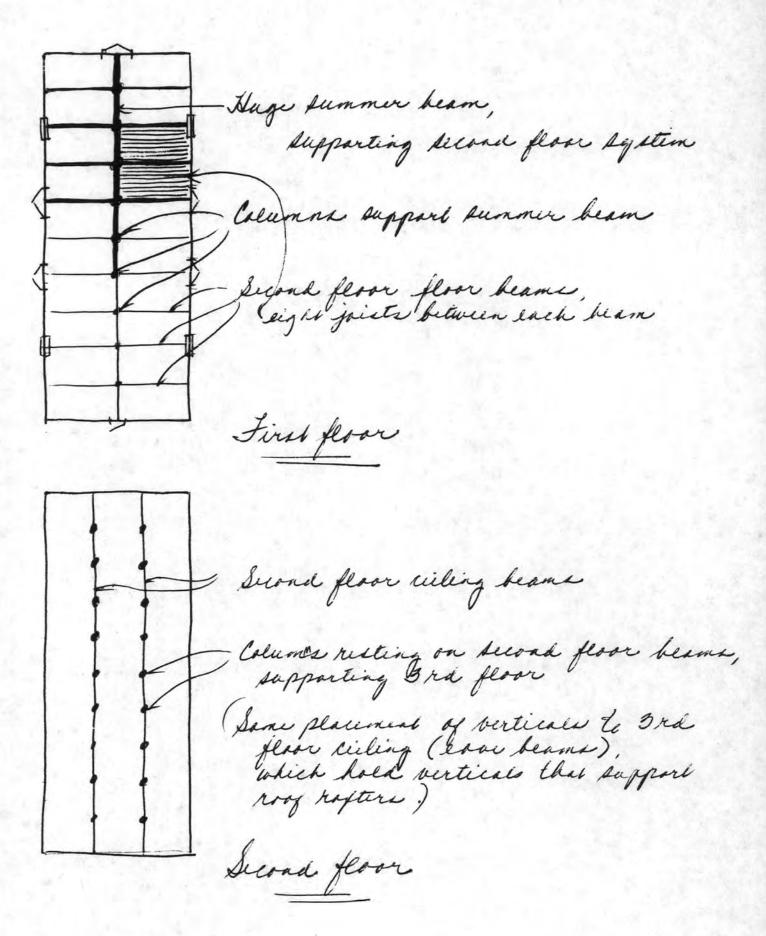
Dry-stone and frame building, 38 x 112 feet, built as a whiskey warehouse. First floor is limestone, tooled, laid in broken courses. East side has two windows, two doors, south end one door, west side three windows, one door, north end one doorway; all doors except south end are double doors. Second and third floors are timber framed and sheathed in weatherboard (which has been covered with vertical barn siding on the west and south sides).

Massive framing system (see drawing) consists of single row of huge timber piers on first floor supporting summer beam. Second floor beams are fitted into the summer at each pier, every 12 feet, with second floor joists mortised into the summer between the beams. On the second floor there is a center aisle, and piers supporting the third floor rest on the second floor beams. These support cross beams at the eave line and the roof system.

Inside of building is whitewashed and now used as a tobacco barn. West side and south end weatherboards have been replaced with vertical sheathing boards.

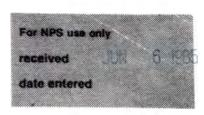
The Rock Spring Distillery was located where the present road is now. The owners ca. 1825 house was northeast of the distillery. Warehouse had direct access to the Ohio River bank until railroad was built between it and the river, after which time the railroad was also used for hauling the whiskey. Railroad right-of-way stakes abutt the warehouse.

NOV 2 6 1986 Bh 29 p. 3 fgm



United States Department of the Interior National Park Service

National Register of Historic Places Inventory—Nomination Form



Continuation sheet

Item number

Page 1017

Multiple Resource Area Thematic Group dnr-11

Sta	te Barren County and oth	ners, KENTUCKY	COVER	Imy Schlosel 1
Nor	nination/Type of Review		Date/S	ignature
1.	Bloody Bucket Tavern	Substantive Review	Keeper	
			Attest	
2.	Stone House on Bracken	Substantive Review	Keeper ASCA	lage 1/8/87
	Creek		Attest	
3.	Stroube House	Animitantias Earle	Keeper ASo	Magel 1/8/8=
		A	Attest	•
4.	Chalfant, Mordecai,	Substantive Review	Keeper Ash	lage 1/8/87
	nouse		Attest	
5.	Rock Spring Warehouse	Substantive Review	Keeper ASA	lage 1/8/87
		Daterm	Attest	
6.	Stone House on DOE/O	WNER OBJECTION	Keeper //	chlagel 1/8/
	Garrison Creek	Substantive Review	Attest	,
7.	Tanner, John, House	Substantive Review	Keeper AS	Wage 1/8/8
			Attest	. / /
8.	Watts House	Audefantive Newtow	Keeper Hach	lagel 1/8/87
			Attest	11
9.	Ogburn, Henry, House	Spirituative Newlon	Keeper 100	Magel 1/8/8
			Attest	1 1
10.	Stone House on Kentucky River	Substantive Review	Keeper &	Magel 1/8/
	WIACI	THE WOLLD	Attest	

ds

WASO Form - 177 ("R" June 1984)

boundary selection

UNITED STATES DEPARTMENT OF THE INTERIOR NATIONAL PARK SERVICE

81000175

NATIONAL REGISTER OF HISTORIC PLACES EVALUATION/RETURN SHEET

		St. Sant	Entive Hevical	
	use (Early Stone Bu	ildings	LIVE REVIEW	
	Bluegrass and Penny	yrile TR)	Working No. 6/4/85/	
Bracken County			Fed. Reg. Date: 2/2/88	
KENTUC KY			Date Due: 1/10/87	
				07
M			Action:ACCEPT/-8	-8/
resubmission			RETURN	
	n or local government		REJECT	
owner objection			Federal Agency:	
☐ appeal	L			
Substantive Review:	sample preq	uest appeal	□ NR decision	
For	Huch Slives Ange wooden wer walls bui technical corrections substantive reasons di	barn — It of Stone to cited below Drotect	Recom./Criteria Accept C Reviewer Aschage! Discipline Auch Hist Date see continuation sheet The flooding of this hit borders cover is	River nfo)
1. Name		Build	Mustr use of drys	tone.
2. Location		TOWN	- Colon Starte C	
3. Classification				
Category	Ownership	Status	Present Use	
	Public Acquisition	Accessible	and the second s	
4. Owner of Property				
5. Location of Legal Desc	cription			
6. Representation in Exis	ating Surveys			
Has this property been de	termined eligible?	res 🗆 no		
7. Description				
Condition		Check one	Check one	
excellent	deteriorated	unaltered	original site	
	ruins	altered	moved date	
☐ good ☐ fair	unexposed	L altered	date	
L tair	unexposed			
Describe the present and	original (if known) physical a	ppearance		
summary paragraph				
completeness				
clarity				
alterations/integrity				
dates				

8. Significance		mar introduced	
Period Areas of S	significance—Check and justify belo	ow	
Specific dates	Builder/Architect		
	ance (in one paragraph)		
summary paragrap	h	-gnetiti	lock Spring Manglones (Mart : " to a !!
completeness		fre Trans	" Terr sentials of metuliant forting ?
clarity			y touch the sons
applicable criteria	os shaskad		Very Minney
☐ justification of are ☐ relating significant			
context	to the resource		
relationship of inte	egrity to significance		
☐ justification of exc			
other			
1.1.207		South Brown	Building the tree
		The state of the s	
9. Major Bibliographi	cal References	ALLENO WILL	-121-25 WELLING
10. Geographical Date	a	A Company	Transfer of the same
T. 15 1		11 miles 10 10	Vincia and a Cityle All
Acreage of nominated	property	25 HM30 00	
Quadrangle name	in the factories and the same		
UTM References	The state of the s	le del	
Verbal boundary desc	ription and justification	4000	
and the	C. Kenney Charles and A.		
11. Form Prepared B	у		
12. State Historic Pre	eservation Officer Certification		
The evaluated signific	ance of this property within the st	ate is:	
nation	alstatelo	cal	
On the Ulintary in December	-si Officer sistreet		
State Historic Preserva	ation Officer signature		
title	date		
title	date		A francisco de la companya de la com
13. Other			
Maps			
Photographs			
☐ Other			
0	41.1		
Questions concerning	this nomination may be directed	.00	
Signed		Date	Phone:









Please refer to the map in Chalfant, Mordecai, House for this property

Reference Number: 87000142