		Site	#_	BK-23		
age	1	of	3	Pages		

KENTUCKY HISTORIC RESOURCES INVENTORY

_					
1.	Name of Site: Stroube House	16.	Date: ca.1820	1	2
2.	Prehistoric Site Building X Object Historic Site Structure Other	17.	Style:	_[-
3.		-/-	Federal]	В
	on east side of road, near Augusta	18.	Architect/Builder:		
4.	ADD/County:				
	Buffalo Trace/Bracken [012]		No. of Stories: 1 1/2 plus cellar	rl	В
5.	Original Owner: Stroube?	20.	Original Floor Plan: Four room	1	Н
6.	Other Names:			N.A.	
7.	Owners Name:	22.	Roof Form & Original Material: Gable		
	Charles Schweitzer	23.	Structural Material:		
8.	Owners Address:		Stone	[В
	Route #1	24.	Exterior Finish: Stone		S
	Augusta, Kentucky 41002	-	Voussoirs	[0
9.		25.	Foundation Material:		٨
	Meets National Register [D]		Stone		A
10.	Status & Date: Nat.Landmark Nat.Register Local Landmark 4/27/7 Landmark Cert. HABS/HAER	3	Major Alterations: Moved Wall Treat. Additions wing None Outbuildings: hewn frame smoke he	ouse,	
11.	N.R.Group		log pen barn	_ [2
	District Name []	28.	Original Use:		
	Mult.Resource Area []		Residence	-	A
	Thematic Name Early Stone Buildings[]	29.	Present Use:		
12.	Historical Theme:		Residence		-
	Primary: Architecture [C]	30.	Condition:	r	
	Secondary: Settlement [K]	21	Excellent	Yes	Α_
	Other: []	31.	Endangered	No -	
13.	Statement of Significance:	21	Attach Photos	NO	X
	Only four room plan stone house in State. In excellent condition with original woodwork.	7		7 - 3	7
14	History:				
14.					
	Thought to have been built by Stroube family.		~		

TO DOULCE OF HISCOLICAL THIOLINGLION	15.	Source	of	Historical	Information
--------------------------------------	-----	--------	----	------------	-------------

33. Prepared by: Carolyn M. Wooley
34. Organization: Kentucky Heritage Council
35. Date: April 1984 33. Prepared by:

JUN 6 1985

		Site	#	BIL	43
age	2				Pages

KENTUCKY HISTORIC RESOURCES INVENTORY

36. UTM Point of Primary Building: 17 340420 4293100		38. G.I.S. Mod. [] 39. Coordinate Accuracy []
40. UTM Points of Boundary: A. 17240740 4293380 C. B. 17240780 4293810 D.	17 240530 4293830	E
41. Total Acreage in Present Property	: . 42. Acreage Inc.	luded in Nominated Boundary; a 53
As site Plan and Boundary Description Lite encircula in A.B.C.L as shown C. K is on the road. Boundary incinaus Arac kraw, Imore house and log born. L. A is with a Cruch.		house more N
	2	В

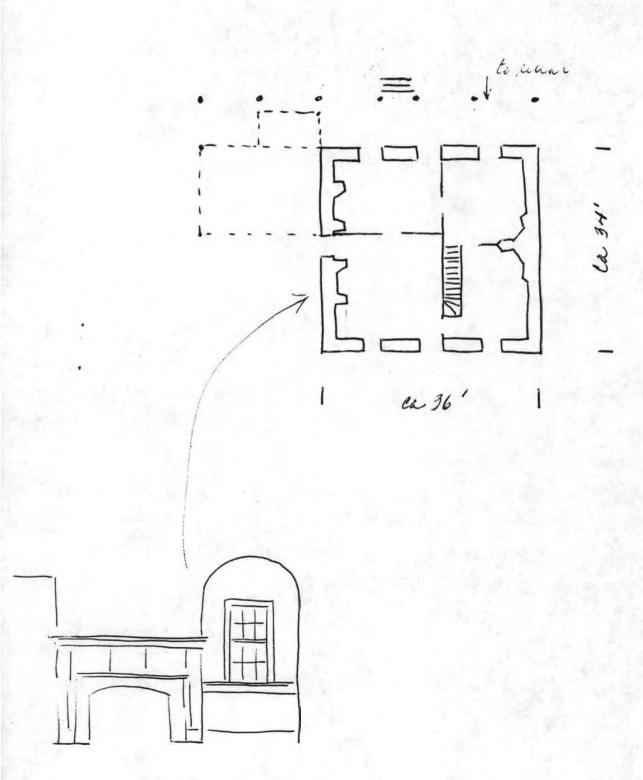
44. Description and House Plan:

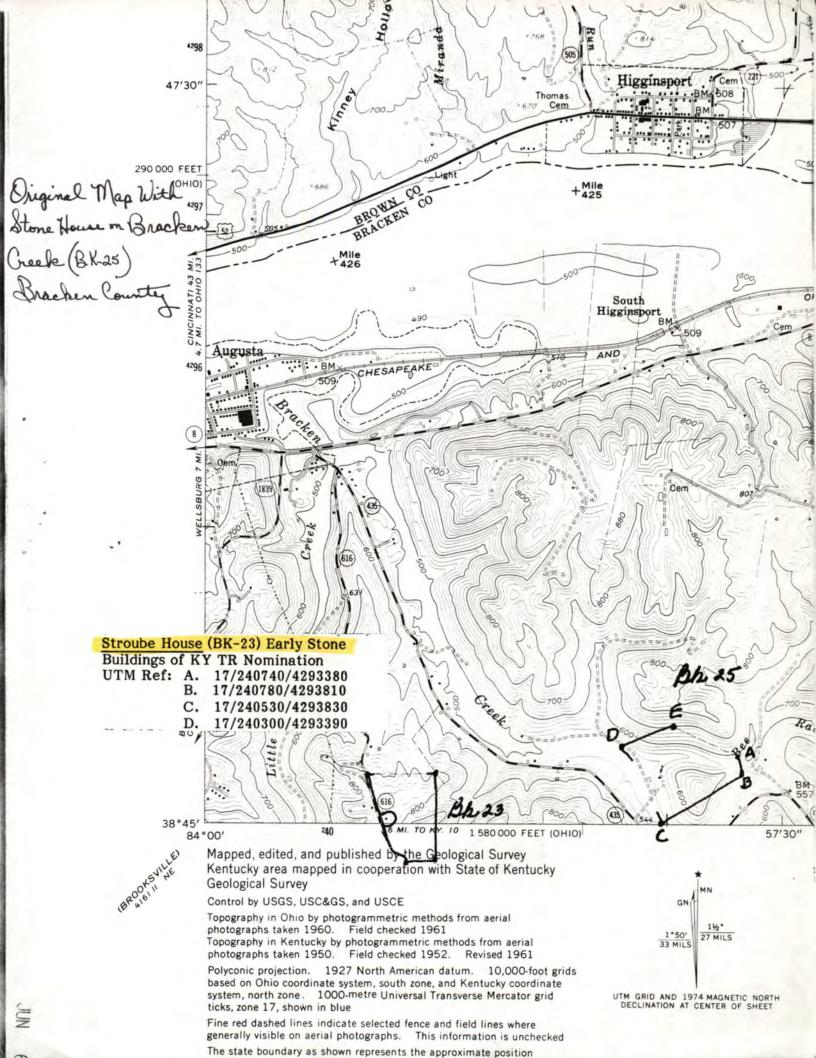
Three bay, 1 & 1/2 story, double pile dry stone house. Upper Ordovician limestone, Fairview Formation. Stones tooled and coursed. Voussoirs. Pegged frames (some covered with aluminum). Plan is hall parlor at front, two rooms deep, creating four-room plan. Interior chimney each gable end (top of south chimney removed. On north end of house fireboxes are parallel to wall, separated by 1/2 round arch above which they are joined. Window in arched space between fireplaces (photo +/). Hall mantel of architrave trim; press to west of mantel; hall chamber (dining room) has shelf mantel. South chimney has diagonal fireplaces in southwest and southeast rooms. Enclosed corner stair arises from hall east of doorway to southwest room; space taken from southwest room; cellar stairway below the corner stair, descending from southeast room (straight flight). Log joists. Ovolo trim, chairrail throughout. No fires upstairs or in cellar. Lift latch with brass knob on door to stairway. Double thickness front and rear doors are 6 panel outside, beaded vertical boards inside.

Kitchen wing added on north end and porch across rear. Additional cellar access under porch may not be original.

House atypically situated on crest of ridge between Bracken Creek and Little Bracken Creek with vast views of creek valleys. Has hewn frame smokehouse and log-pen barn.

UN 6 1985





HIGGINSPORT QUADRANGLE OHIO-KENTUCKY 7.5 MINUTE SERIES (TOPOGRAPHIC) 249 WAHLSBURG 3 MI 83°52′30″ 38°52′30″ 55' 1 600 000 FEET (OHIO) 248 Georgetown : 320 000 FEET RAILROAD (OHIO) O GRADE 4306 68 BM 927 (125) BM 928 County Hospital Trailer Park 928 X 4304 Opossum 4303 x 865 Mood 68 ×872 1 4301 NE

WASO Form - 177 ("R" June 1984)

UNITED STATES DEPARTMENT OF THE INTERIOR NATIONAL PARK SERVICE

NATIONAL REGISTER OF HISTORIC PLACES EVALUATION/RETURN SHEET

Stroube House (Early	Stone Buildings	of				
Kentucky TR)		-				
Bracken County			Substantive Re-	Tan die N	JUN	6 1985
KENTUCKY				Fed. Reg. Da	to: /	
				Date Due:	7/4/85	- 7/21/85
				Action:	_ACCEPT_	1/ 100
resubmission					LRETURN_	7-21-85
nomination by person of	or local government				REJECT	
owner objection				Federal Agen	icy:	
☐ appeal	1					
Substantive Review:	sample	request	☐ appeal		R decision	
Reviewer's comments:	1					
					0.4.	
				Recom./Crite	eria Kerun	n,
				Reviewer	Aschia	ell
				Discipline	TIE THAT	
				Date	ntinuation shee	Company of the Compan
				see co	intilidation silee	
Nomination returned for:	technical correct substantive reas					
1. Name		10				K. B. J. LOW
2. Location						
3. Classification	+				M-A WIN	1 - 1
Category	Ownership Public Acquisition	n	Status Accessi ble	Pre	sent Use	
4. Owner of Property			22.00		Section 200	
5. Location of Legal Descrip	ption				* 1	
6. Representation in Existin	ng Surveys				-	The state of
Has this property been deter	rmined eligible?	☐ yes	□ no			
7. Description						- Total (1)
Condition		Ch	eck one	Che	eck one	
excellent	deteriorated		unaltered		original site	
good	ruins		altered		moved date	
☐ fair ☐	unexposed					
Describe the present and ori	ginal (if known) phy	sical appearan	ce	111 1		47
	Ano Ho	outh	ildings Co approxim	nubur	ng ou n	DI .
summary paragraph	are the	110	na las	nto 1	1to 7	
☐ completeness ☐ clarity	what is	- yaell	albroxes	nave a	1	- Verine
☐ alterations/integrity						
dates						
boundary selection						

	and the second s					
8. Signif	icance	E	Company of	AND THE RESERVE		
Period	Areas of Significance—Check	and justify bel	ow			
	2.4		1. 1	11.	11	
Specific	dates	er/Architect	Kleant	il mi plan	40	
Statemen	nt of Significance (in one paragrap	oh)	,			
summ	nary paragraph			19.5	dibling and	The Passell suicute
☐ comp	pleteness					(F. T. & FE (1975)
_ clarit						Sendlem County
	cable criteria					
	ication of areas checked					
	ng significance to the resource					
conte						
	onship of integrity to significance ication of exception					
other						
- Other						
						7
9. Major	Bibliographical References					
10. Geor	graphical Data	- W-				THE STATE OF THE S
	The state of the s					
Acreage of	of nominated property	-				
	gle name					
UTM Ref						
/		-				No rest and the latest
Verbal bo	oundary description and justificat	ion				
11. Forn	n Prepared By	78 7 7 7			77.7	
			1			No. 400%
	Historic Preservation Officer Ce					
i ne evalu	uated significance of this property	within the st	ate is:			
	national state	lo	cal			THE P. P. LEWIS CO., LANSING, MICH.
	state		Cai			
	toric Preservation Officer signature	re				
State His	Particle and Committee of the more desirable and					
State His						
State Hist	date					
title						
title	er	itimal	-			
title	er	itimal	5 may The	**		nomenatia susper
title	er	itimal and USG	5 map the	et indicate.	aren of	nominatia proper
title	er	itimal and USGS	smap the	at indicate.	e aren of	nominatia peopler
13. Other	Please promise T Bu ographs Please retype to	itimal and USG.	smap the	at indicate.	iges are	acceptable
13. Other	Please promise T Bu ographs Please retype to	timal and USG.	smap the	toped pa	iges are	acceptable panditional
13. Other	Please promise T Bu ographs Please retype to	timal and USG.	smap the	toped pa make	iges are	acceptable p and Explanat
13. Other	Please promise Topse to sconcerning this nomination may	be directed to	se nos the	toped parte ompletely	iges are sure ma	acceptable p and Explanat
13. Other	Please promise T Bu ographs Please retype to	be directed to	smap the	toped por make completely	iges are sure ma	acceptable p and Explanat

NUV 60 1000

KENTUCKY HISTORIC RESOURCES Individual Inventory Form

Resource #	BK-23
BRACKEN	County

1. Name of Resource: Stroube House 2. Original Owner:		te: Original Buil Addition	ding Ca.	1820		1	8]
Stroube ? 3. Other Names:	17. Sty		Fed	deral]	21	.]
4. Prehistoric Site Building X Object Historic Sité Structure Other	18. Arc	chitect/Build		cnown				
5. Location: East side KY 616, 4/10 mile south of KY 435, vicinity of Augusta		of Stories: ginal Floor all/parlor	One Plan: Do) four-	uble pil	f e		1.5 4 R	
6. Owner's Name: Charles Schweitzer [P]	21. Sing	gle Pile of Form & M Gable	Double	e Pile	X Origi	N.A.		
7. Owner's Address: Route #1 Augusta, Kentucky 41002		erior Mater	Sto	ne]	S]
8. Evaluation: [G] 9. Recognition & Date: Nat.Landmark Local Landmark 4/27/73		ındation Ma	1000			1	S]
Nat.Register HABS/HAER Highway Marker KY Inventory KY Landmark Certificate	N	jor Alteration Moved/Rebu	ons:	None				
10. N.R.Status & Date: 11. N.R.Group:	Arc	cial Feature ch between	chimney					
District Name: [] Mult.Resource Area: [] Thematic Name: Early Stone Buildings]		tbuildings: ginal Functi	log pen		okeno	use [2]
12. Historical Theme: Primary: Architecture [030]		sent Use:	Residen		- 175		01A	_
Secondary: Settlement [140] Other: []	31. Cor	ndition:	Residen				01A	
Only four-room plan, early stone house in the	32. End	langered:	Excelle	ıc		es _ No _	E	
State. In excellent condition with original woodwork.	33. Att Rol	ach Photos:	to Nos:2	7-37 _{No}	of S	lides	X	

15. Source of historical information and/or contact person:

Thought to have been built by Stroube

Charles Schweitzer, Owner

14. History:

family.

34.	Prepared by:	Carolyn Murray-Wooley
35.	Organization:	Kentucky Heritage Council
	Date:	Anril 1984
37.	New Survey	Resurvey XX

KENTUCKY HISTORIC RESOURCES Individual Inventory Form

Resource # BK-23

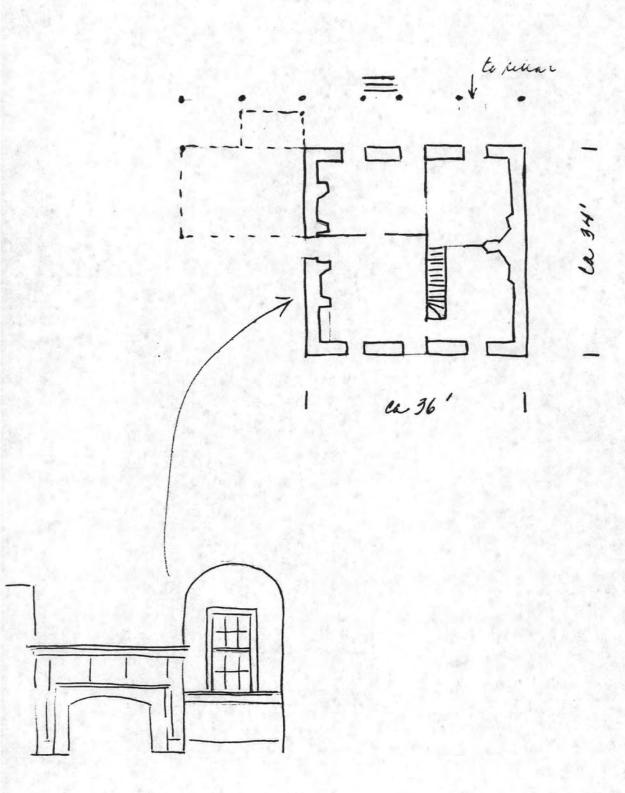
38.	UTM Point of Primary Building: Quadrant: Higginsport	Zone 1 7	Easting 2 4 0 4 2 0	Northing 4 2 9 3 1 0 0	39. G.I.S. N 40. Coordi.	Mod. [Accuracy [
1.	UTM Points of Boundary (for N. R	. eligibl	e sites only):	7		
	A. 17 240740 429338 B. 17 240780 429381 C. 17 240530 429383	3 0 3 0 3 0	D E F		00 429339	9 <u>0</u>
2.	Total Acreage in Present Property Site Plan (and boundary description				proposed N.R. b	oundary: ca. 53
sho Bou smo is v The of visi	wn. C-D is on the road. Indary includes stone house, okehouse and log barn. D-A with a creek. A acreage included is a portion the (original) farm and is tible from the house. Be barn on the north side of complex is non-contributing. I brownhaling huildning		born	Smake house log bar	B	Now in the second of the secon

45. Description and House Plan:

Three-bay, one and one-half story, double-pile, dry-stone house. Upper Ordovician limestone, Fairview Formation. Stones tooled and coursed. Voussoirs. Pegged frames (some covered with aluminum). Plan is hall parlor at front, two-rooms deep, creating four-room plan. Interior chimney each gable end (top of south chimney removed). On north end of house fireboxes are parallel to wall, separated by one-half round arch above which they are joined. Window in arched space between fireplaces. Hall mantel of architrave trim; press to west of mantel; hall chamber (dining room) has shelf mantel. South chimney has diagonal fireplaces in southwest and southeast rooms. Enclosed corner stair arises from hall east of doorway to southwest room; space taken from southwest room; cellar stairway below the corner stair, descending from southeast room (straight flight). Log joists. Ovolo trim, chair rail throughout. No fireplaces upstairs or in cellar. Lift latch with brass knob on door to stairway. Double thickness front and rear doors are six panel outside, beaded-vertical boards inside.


Kitchen wing added on north end and porch across rear. Additional cellar access under porch may not be original. The kitchen is non-contributing; it does not seriously detract from the house.

House atypically situated on crest of ridge between Bracken Creek and Little Bracken Creek with vast views of creek valleys. Has hewn frame smokehouse and log-pen barn.



United States Department of the Interior National Park Service

National Register of Historic Places Inventory—Nomination Form




Continuation sheet

Item number

Page 147

Multiple Resource Area Thematic Group dnr-11

Stat	te Barren County and oth	mers, KENTUCKY	Co	VER Long Schlage 1/
Non	nination/Type of Review			Date/Signature
1.	Bloody Bucket Tavern	Substantive Review	Keeper	
		· ·	Attest	
2.	Stone House on Bracken	Endstantive Review	Keeper	ASch (agel 1/8/87
	Creek		Attest	
3.	Stroube House	Aviotentias Keylo	Keeper	ASchlage 1/8/87
		-	Attest	
4.	Chalfant, Mordecai,	Substantive Review	Keeper	Ashlage 1 1/8/87
	House		Attest	
5.	Rock Spring Warehouse	Substantive Review	Keeper	A Schlage 1/8/87
		T. A. american	Attest	
6.	Stone House on DOE/O	WNER OBJECTION	Keeper	Ashlagel 1/8/8
	Garrison Creek	Substantive Review	Attest	• / ·
7.	Tanner, John, House	Substantive Review	Keeper	ASchlage 1/8/8
			Attest	
8.	Watts House	Sweetantive Review	Keeper	Achlagel 1/8/87
			Attest	
9.	Ogburn, Henry, House	Spirituative Newton	Keeper	Aschlagel 1/8/65
			Attest	
10.	Stone House on Kentucky		Keeper	Schlagel 1/8/8
	River	Substantive Review	Attest	8



boundary selection

UNITED STATES DEPARTMENT OF THE INTERIOR NATIONAL PARK SERVICE

NATIONAL REGISTER OF HISTORIC PLACES EVALUATION/RETURN SHEET

Strouble House	e (Early Stone Build:	ings of	
KentuckyOut	er Bluegrass and Pen		
Bracken County	y		
KENTUCKY		the same and the same	Working No
		Bustantiva Review	Fed. Reg. Date: 2/2/89
			Date Due:
1			Action:ACCEPT 1-8-87
resubmission	the will be a first the second		RETURN
The state of the s	on or local government		REJECT
owner objection			Federal Agency:
☐ appeal	-1.		16/10 (160)
Substantive Review:	sample req	uest appeal	☐ NR decision
Reviewer's comments:			
0.	Alica Hi. ont	en an all	A
Bus	raing was in	os wings,	Recom./Criteria/Cept C
Δ.	· done et	me blass	Reviewer Aschlage
100	n of carry si	ne mago	Discipline / with that
V	1.0	- There's	Date 1/7/87
a	Iding Mustration of saily sto	1	see continuation sheet
	technical correctionssubstantive reasons di	cited below	and the second of the second o
1. Name		1	
2. Location			
3. Classification			
Category	Ownership	Status	Present Use
	Public Acquisition	Accessible	
4. Owner of Property			y control of the second of the second
5. Location of Legal Des	scription		
6. Representation in Ex	isting Surveys		A Company of the Comp
Has this property been d	etermined eligible?	yes 🗆 no	
7. Description			
Condition		Check one	Check one
excellent	deteriorated	unaltered	original site
good	ruins	altered	moved date
fair	unexposed		
Describe the present and	original (if known) physical a	ppearance	artistic and the second second
summary paragraph			
completeness			
☐ clarity			
alterations/integrity			
dates			

8. Significance		
Period Areas of Significance—Check and	d justify below	
	Transfer Little	
Specific dates Builder/ Statement of Significance (in one paragraph)	Architect	
Statement of Significance (in one paragraph)		and the state of t
summary paragraph		
completeness		
Clarity	The state of the s	
☐ applicable criteria ☐ justification of areas checked		
relating significance to the resource		
context		
relationship of integrity to significance		
iustification of exception		
other		
	About Bright	and a Allerta
Leave the same		and a second
9. Major Bibliographical References	- Jeggson	211- 11 11
10. Geographical Data		10 0 0 0 0 0 0 0 0 0 0 0 0 0 0 0 0 0 0
		W. C. C. Sandall
Acreage of nominated property		
Ouadrangle name		
UTM References		
Verbal boundary description and justification	on	
11. Form Prepared By		
12. State Historic Preservation Officer Cert	rification	
The evaluated significance of this property		
national state	local	
0		
State Historic Preservation Officer signature		
title date		
		The section of the se
13. Other		
Maps		
Photographs		
☐ Other		
Questions concerning this nomination may	be directed to	
Signed	Date	Phone:













Please refer to the map in Stone House on Bracken Creek for this property

Reference Number: 87000199