KENTUCKY H	IISTORI	C RESOURCES INVE	NTORY Site No.	CP-89	
1. Historic Name(s) Tiemeyer House (22. ADD/County Campbell	019			
Original Owner	23. U.S.G.S. Quadrant (15'/7	(5') G.I.S. Mod.			
2. Present Name Tiemeyer House	Withamsville	1,3,5			
3. Location	Vi	2.	THE STATE OF THE S	4131213101010	
Ky8 Highway 8, Melbour	Zone Easting Northing				
4. Owner's Name George W. and Agne	25. Coordinate Accuracy				
5. Owner's Address	26. Prehistoric Site Object				
Highway 8, Melbour	Historic Site Structure Building Other				
6. Open to Public 7. Visible from road		8. Ownership Private			
Yes No XX Yes XX No 9. Local Contact/Organization	-		27. National Register District Name: GERMAN SETTLEMENT PROPERTIES FOUR MILE CREEK AREA		
		State			
Campbell County Heritage League		Federal	28. Significance Evaluation		
10. Site Plan with North Arrow	11. Archite	ect		D	
	12. Builder		and the same of th	Date	
		Ellison	National Landmark		
	13. Date C.1906		Landmark Certificate		
	1000	A. 6 B.	Kentucky Survey X	May 17, 1979	
	14. Style	ernacular V	Local Landmark		
	111111111111111111111111111111111111111	ernacular			
	B.	111-6	30. Historic Theme Primary Architecture		
		Dwelling A	Secondary Ethnic History C C		
	16. Presen			celture A	
	Dwell		31. Endangered	Yes	
	17. Condit	17.1	32. Preservation Project Statu	No A	
18. Description	Excel No. Stories	10110	32. Freservation Project Statu		
Two story, single pile brick I	No. Stones	C	Actual Cost in \$1,000s	Trend	
house with two story brick ell.	Single Pile	XX. NA	33. ATTACH PHOTO		
	Double Pile	9	33. ATTACH PHOTO		
this house is almost identical	Floor Plan	لتا			
in plan and appearance to the Trutschell House (CP-88).	Structural				
Symmetrical, five-bay front		A. C B.	加麗人 湯		
elevation, transomed entrance	Decorative	1 - 1	建筑地面积	:1014	
and ashlar limestone foundation	Section 1				
Windows are two-over-two with the distinctive segmental arch		В. Ц	int and		
	Roof Form				
lintels. Stretcher bond wall (Continue on Back)	Gable:	Asbestos	24		
19. History Built circa 1906 by William Tien	mever	Tiemever, born in	Roll No.		
Germany in 1864, came to Cincin	Picture No. 27-34				
first was employed in a stone q	Direction				
worked for a man named Yatze in	34. Prepared by: Carolyn M. Torma				
married Mr. Tiemeyer in 1896.	Edward A. Chappe				
20. Significance Significant as an example of a	brick I	house and for	35. Organization		
its association with German set	Kentucky Heritag	ge Council			
County. Original log house, bui	36. Date May 17, 1	The state of the s			
21. Source of Information George Tiemeyer		B. Staff Review			
Tenth Census of the United State	11/6/82 S. Gordon				
	S. GOLGOII				

18. treatment. New asbestos roof replaced slate roof in early 1982. Colonial style porch probably added.

Outbuildings include a square stone smokehouse and combination barn-garage. The smokehouse, situated only 15' from the east elevation of the house, has a segmental arch door lintel and metal hip roof with cupola. Immediately west of the house is a frame barn with raised stone foundation. Reputed to be between 100-125 years old, the barn has been considerably altered. Garage doors and aluminum siding comprise the most obvious changes.

19. first husband, Mr. Gwesink had purchased the farm c. 1890 and lived in a temporary frame house while the brick house was being built. William Tiemeyer, who quarried and hauled the stone for the house, married Mrs. Gwesink after her husband was killed in a farming accident. Joe Ritter (see CP-92) stayed with the Tiemeyers as he cut and laid the foundation. Pat O'Brien was the carpenter and Isaac Ellison of Melbourne fired and laid the brick. Ellison is listed as a "brick mason" in the 1880 census. Original slate roof put on by Slate Rust of Monmouth Street in Newport. Stair newels and balusters were turned by Nealy Willison of Brent. The present owner, George Tiemeyer (William's son), was an artist and illustrator by occupation. From 1915-1917 he trained at the Cincinnati Art Academy and subsequently entered his first job as an illustrator for U.S. Lithography in Cincinnati. Mr. Tiemeyer celebrated his 84th birthday in 1982.

20. was demolished by William Tiemeyer many years ago. This house is one of four along River Road built by Isaac Ellison.

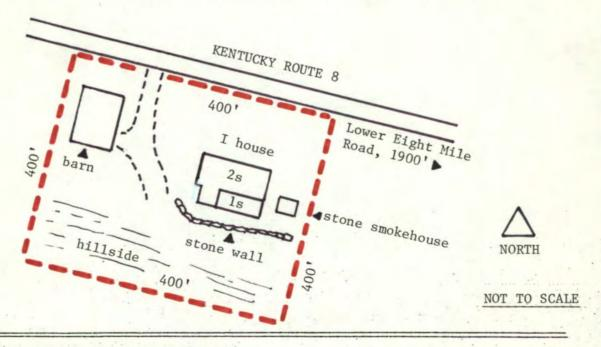


KENTUCKY HISTORIC RESOURCE INVENTORY SUPPLEMENT BOUNDARY AND LOCATION INFORMATION

Historic Property NameTiemeyer	House	Site # CP-89		
Multiple Resource/Thematic Nominat	ion Title Germ	a a 1 B 1		
U.T.M. Coordinates - List multiple	UTMs if prope	rty is ten or more acres.		
A. 16 729010 432300	O D			
В	E			
C	F			
Verbal Boundary Description	Acreage	3.6 acres		

Beginning at a point on the south side of Kentucky Route 8, being 1900' northwest of Lower Eight Mile Road, proceed south 400', then proceed west 400', then proceed north 400' until reaching the right-of-way of Kentucky Route 8, then proceed east 400' along the south side of said highway until reaching the point of origin. Boundaries include house, stone smokehouse, and barn.

Sketch of Site Plan (Showing outbuildings, structures, landscape features and the site boundary as described above.)

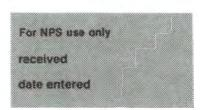


Official Courthouse Property Reference:

County Book: Page 24, Parcel 4.

United States Department of the Interior National Park Service

National Register of Historic Places Inventory—Nomination Form



Continuation sheet

Item number

Page 143

Multiple Resource Area Thematic Group dnr-11

Sta	te Kentucky			
Noi	mination/Type of Review			Date/Signature
	Braun, John, House	Entered in the National Register	Keeper	
2.	Reitman House	Entered in the National Register	Attest	3/9/83 Delous Byer.
3.	Gubser-Schuchter Farm	Entered in the National Register	Attest	3/9/83 Selone/Byen
1.	Tiemeyer House	Entered in the National Regist	Attest	3/9/83 DelourByen
5.	Heiert Farm	Entered in the National Register	Attest	3/9/83 Xlebruf3ge
6.	St. Joseph's Catholic and Cemetery	Church Substantive Review	Attest Keeper Attest	Lude M Chilland accept Patrick Andres 5/1/83
7.	Barth, Peter, Farm	Entered in the Mational Register	₹Keeper	3/9/83 SelonesByen
3.	Uebel House	Entered in the National Register	Attest VKeeper Attest	3/9/83 DelousByen
	Leick House	Merical Register	√Keeper	3/4/83 SelverByer
.0.	Blenke House	National Register	Attest	3/9/83 Xelour By

IATIONAL REGISTER OF HISTORIC PLACES


Inited States Department of the Interior intional Park Service

Creek Area TR) Campbell County			
Samppell County	· ·		
CENTUCKY			
ENTOCKI	Working No		
	Fed. Reg. Date: 2.7.84		
-	Date Due: 2/24/83 - 3/10/8		
•	Action: ACCEPT 3/9/8		
resubmission	RETURN		
nomination by person or local governme	nt Entered in the REJECT REJECT		
owner objection	Federal Agency:		
appeal			
	appeal NR decision		
Reviewer's comments:			
	Recom. / Criteria		
	Reviewer		
	Discipline		
	Date		
	see continuation sheet		
2. Location			
3. Classification			
Contract America Metro America Has			
Category Sumership Status Present Use Public Acquieltien Accessible			
Category Generalip Status Present Use			
Cotopory Comorship Status Present Use Public Acquisition Accessible 4. Owner of Property			
4. Owner of Property 5. Location of Legal Description			
4. Owner of Property 5. Location of Legal Description	p7		
Cotopory Sumorship Status Present Use Public Acquisition Accessible 4. Owner of Property 5. Location of Legal Description 6. Representation in Existing Surveys has this property been determined slighter	27		
5. Location of Legal Description 6. Representation in Existing Surveys has this property been determined slighter 7. Description	27 pes no		
5. Location of Legal Description 6. Representation in Existing Surveys has this properly been determined eligible 7. Description Canadition Gheck one Check one original site	p7		
Cotogory Demorship Status Present Use 4. Owner of Property 5. Location of Legal Description 6. Representation in Existing Surveys has this property been determined display 7. Description Check one Check one	27		
Cotogory Demorship Status Present Use 4. Owner of Property 5. Location of Legal Description 6. Representation in Existing Surveys hos this property been determined display 7. Description Condition determined unaffered original site good nums aftered moved date moved	17 yes no		
Present Use Public Acquisition Accessible 4. Owner of Property 5. Location of Legal Description 6. Representation in Existing Surveys has this property been determined eligible 7. Description condition	27		
Conception Concep	27 pes no		
Public Acquisition Accessible 4. Owner of Property 5. Location of Legal Description 6. Representation in Existing Surveys has this property been determined eligible 7. Description Constition Check one Check one especially aftered original site moved date moved date moved date moved date complete the present and original (N known) physical appearance summary paragraph completeness	27		
### Status Present Use 4. Owner of Property 5. Location of Legal Description 6. Representation in Existing Surveys has this property been determined of spice	27		

<i>*</i>
ion
ted to
Phone: 202 272 - 35
Phone: 202 272 - 35







Please refer to the map in the Multiple Property Cover Sheet for this property

Multiple Property Cover Sheet Reference Number: 64000220