NPS Form 10-900-a	OMB No. 1024-0018
(3-82)	Exp. 10-31-84
United States Department of the Interior National Park Service	For MPS was unly
National Register of Historic Places	received
Inventory—Nomination Form	date entered
Owen County, Kentucky Continuation sheet Historic Resources of OwentonItem number	Page

Central Owenton Historic District Description

The Central Owenton Historic District is located in the center of the oldest part of town (see map 6), and includes the business area of W.Seminary from Main to Madison (see photos 1, 2, 3, & 4), the 100F Building and the jail at Seminary and Madison (see photo 5), the Courthouse Square (see photos 6, 7, 8, & 9), and the business block of North Thomas from Bryan to Seminary (see photos 10, 11). The majority of the buildings date from the 1890s through 1905, with some earlier examples such as the jail and the Courthouse, and several buildings constructed between 1905 and 1925. All of the buildings within the district serve commercial or governmental functions. All but the Arnold Building (site 5) are of brick; most are two-story. The prevailing style is eclectic, with details reflective of turn-of-the-century decorative elements. The later additions are compatible in terms of scale, materials, and placement in the streetscape.

A description of the district boundary may be found in Item 10. Map 7 shows both the legal boundaries of properties within the district and the directions from which photos 1 through 11 were taken. The district boundaries were chosen to enclose the most cohesive section of the central business are. The blocks west of the Courthouse Square (with the exception of the jail) and north of the Courthouse Square no longer retain their historical or architectural integrity. Although both areas retain their commercial function, they are made up of modern intrusions (such as parking lots and late 20th century buildings) and historic buildings which have been significantly altered and no longer reflect their original appearance. There is one non-contributing element within the district boundary. This is 101-103 North Thomas Street (site A, see foreground photo 10), built in the 1940s.

All of the remaining buildings within the district are contributing elements. Most have been altered to some degree over the years, but all retain a sense of their original architectural integrity. Individual survey forms for all numbered sites (see map 6) are included as accompanying documentation.

Boundary Description and Justification

Beginning at the NW corner of the Owen County Jail lot (see map 7 for point of origin) and proceeding south along the western property line, then east along the southern property line and crossing West Seminary Street to the NW corner of the IOOF Building lot (205-207 W.Seminary). Then south along that western property line and east along the southern property line, crossing Madison Street to the western property line of 169 W.Seminary. Following that western property line south to the southern property line, and then east along the southern property lines of 169 through 137 W.Seminary to the western side of S.Thomas (Court) St. north along S.Thomas and crossing east to the southwest corner of 135 W.Seminary. Continuing east along the southern property lines of 135 through 101 W.Seminary, and then north along the eastern property line of 101 W.Seminary to its northeast corner. Then west along the south side of W.Seminary, crossing north to the southeast corner of 101 N.Thomas (Court) Street. Then north following the eastern property lines of 101 through 125 N.Thomas to the south side of Bryan Street; west and then crossing north to the southeast corner of 106 W.Bryan. Continuing north along the eastern property line of 106 W.Bryan and then west along its northern property line to the east side of N.Thomas Street. Then south along the east side of N.Thomas to the northwest corner of the First Farmers' Bank Building (127 N.Thomas). Crossing N.Thomas and continuing west along the northern property line of the Courthouse Square; then south along its western property line and crossing west at Madison Street to follow the northern property line of the jail lot to the point of origin.

NPS	Form	10-900-a	
(3-82))		

United States Department of the Interior National Park Service

National Register of Historic Places Inventory—Nomination Form

Owen County, Kentucky Continuation sheetHistoric Resources Of Owenton Item number

For NPS us	ce sorty
racetved	
date emier	eđ

Page

OMB No. 1024-0018 Exp. 10-31-84

Central Owenton Historic District Statement of Significance

The Central Owenton Historic District is significant as the focus of government and commercial activities in Owen County. The district contains the best collection of commercial architecture in the county. The central business district around the Courthouse Square was comprised of a variety of commercial buildings (see map 4). Only three of the present buildings on W.Seminary predate the fire of 1893, and all were damaged to some extent. Although the Kemper, Ransdell and Co. Drugstore (site 3, also photo 3) dates to c.1880, it is difficult to determine its original fabric. This building survived the 1893 fire and another in 1919, and currently retains its 1920's appearance. The other two survivors are Herndon's Hardware Store, c.1892 (site 10, also photo 2), and the Farmers' National Bank Building, c. 1885 (site 9, also photo 2). Both are fine examples of late 19th century commercial style. The bank was built in the Italianate style, with a decorative cornice and hoodmolds over the windows. Herndon's is still in use as a hardware store (now Minch's) and retains its original architectural integrity on both the exterior and interior.

The fire of 1893 demolished the remainder of the 100 blocks of W.Seminary Street, but busines: men were quick to rebuild. A major addition to the business area was the new Masonic Lodge (site 7, also photo 3), built in conjunction with the IOOF in 1894. This large eclectic building housed the lodge halls on the upper level and was rented for commercial use below. The IOOF also built another building for commercial rental, at the corner of Seminary and Madison, in 1898. It is also done in the poular late 19th century eclectic style, with corbeled brickwork and other decorative details (site 2, also photos 5 and 6).

A group of professional men--doctors and lawyers-- built their offices c.1895 in the heart of the central business district (site 8, also photo 2). Although constructed as two separate buildings with a common fire wall, a common front facade was remodeled in the early 20th century. Other commerical buildings along W.Seminary that add to the late 19th century appearance of the district include the Fullilove Building, c.1898 (site 11, also photo 1); Berthel's Restaurant, c.1898 (site 12, also photo 1); and the Henry Block, built by Dr. D.S. Henry in 1899 (site 6, also photo 3).

Owenton's commercial prosperity continued into the early years of the 20th century, and a number of commercial additions were made to the central business area near the Courthouse Square at that time. Some of the early 20th century buildings were a continued response to the fire of 1893. The Knights of Pythias built their lodge hall in 1903 at the southwest corner of Seminary and Main (site 14, also photo 1). The building is in the same popular eclectic style as earlier examples on W.Seminary, and was designed for lodge use on the upper story with the lower level rented for commercial purposes. A small brick building was constructed next door, also in 1903. Built for Otho Carroll as a barber shop, it is of indeterminate style with simple eclectic detailing (site 13, also photo 1).

The Peoples' Bank Building (site 19, also photo 10) was erected at the northeast corner of N.Thomas and Bryan Streets in 1902. This large brick building with richly detailed front facade also housed the post office, local telephone exchange, and a variety of other commercial functions. To its east, on W.Bryan Street, is an early 20th century store building, constructed c.1903 (site 20). Although changes have been made to the facade, this small commercial building adds to the early 20th century sense of time found at the northeast corner of the central business area.

NPS Form 10-900-a (3-82)

United States Department of the Interior National Park Service

National Register of Historic Places Inventory—Nomination Form

Owen County, Kentucky Continuation sheetHistoric Resources of Owenton Item number For NPS use only moniford date entered

Page

OMB No. 1024-0018

Exp. 10-31-84

Central Owenton Historic District Statement of Significance Continued

The adjacent block of N.Thomas Street, across from the Courthouse experienced a destructive fire in 1909. All of the commerical structures on this block post-date the fire. The First National Bank built its new facility on the north end of the block in 1909 (site 18, also photos 8 & 10). An example of early 20th century ecelectic style, the bank was remodeled in 1965 but retains much of its early appearance. The neighboring two commercial buildings were consturcted c.1910-15. Charles Marshall built his Ford dealership next to the bank, with the car lot to the rear (site 17, also photos 8 & 10). Although the building has a new store-front, it is an integral part of this early 20th century block. The Fullilove Building, next door (site 16, also photo 10), also adds a sense of style and time, with its typical design of street level store and apartment above.

That same building style can be found at the opposite end of the central business area, on W. Seminary Street. A fire in 1919 destroyed the western part of the block opposite the Courthouse, and new stores were built to replace those lost. The Arnold Building (site 5, also photo 3) is the only concrete structure in the Central Owenton Historic District. Built in 1920, it has new siding on the lower level but retains its original sense of scale and design. Next door, Mollie Stonestreet built her store c.1922 (site 4, also photo 3) in a similar style.

The 1920s marked the end of Owenton's commercial prosperity--due to a variety of modern technological advances and a drop in population--and there has been little change in the architectural component of the town since that time. Owenton still serves as the govern-ment and commercial center of Owen County, and the present-day city, particularly the down-town area, appears much the same as it did in the early part of the century.

The majority of Owenton's late 19th and early 20th century buildings are still in active use. Because it remains historically intact and continues to reflect its original sense of time, Owenton's architecture stands as an important and informative historical record of a small Northern Kentucky commercial center.

.

ON0-55

		Site No.	
1. Historic Name(s) Owen County Jail	1 8 1 1 1 1 1 1 1 1 1 1 1 1 1 1 1 1 1 1	28. ADD/County NKADD/Owen	094
Original Owner Owen County Fiscal Co	urt	29. U.S.G.S. Quadrant (15'/75')	G.I.S. Meod.
2. Present Name			Lul
Owen County Jail		30. UTM Reference	
3. Location 102 N. Madison Street		Zone Easting	Northing
4. Owner's Name Owen County Fiscal Co	urt	31. Coordinate Accuracy	
5. Owner's Address		32. Prehistoric Site O	bject
100 N. Thomas, Owento	24		ructure
	if and the states of the	Building O 33. National Register District Name:	ther
Yes No X Private Local L	State Federal	Central Owenton .	- Lill
8. Site Plan with North Arrow	Architect/Builder	34. Significance of Evaluation	
lot 2-13	H.P. McDonald	listed-National I	
Less than I acre	1876 A. 5 B. L	35. Status Date	
ev di moque di suite di si	II. Style	National RegisterX	1977
ATTEN ATTEN	^ Italianate	Landmark Certificate	look
Ville S Di	B	Kentucky SurveyX	1974
	county jail J	Local Landmark	
	13. Present Use not in use	HAB5/HAER	
	at present time	Primary _architectu	ce C
	fair C	Secondary governmen	10
	15. Stories, No. of	Other 37. Endangered	
16 Description	2 story C		YesX
	17. Single PileNA	38. ATTACH PHOTO	110
center entry; front door has transom and curved cornice	Double Pile X		1.000
above, leading to vestibule	side passage L	gee also photos	5 god 6
within. Flanked by windows -	19. Structural Fabric	and	
(casement) with grillwork	brick A.C. B. L		
over the glass, stone sills, - and plain cornice window	20. Decorative Fabric	7.	Yelf-
heads. Second story has two	common bond	1 and inter	
arched windows with grillwork and curved cornice window	21. Roof Form & Material hip, seamed metal		
heads. Plaque in center gives			
date of construction. South	brick G	The state of the s	
	23. Outbuildings		
reached by stone steps; flanked by 6/6 double-hung		Roll No. 2	-
windows with brick segmental	24. Alterations Additions	Picture No. 30	31
arches. Four arched (over)	Moved Wall Treatment	Direction from NE, f:	rom SW
25. History In March of 1875, the Owe	en County Court	39. Prepared by:	Del deres
appointed a committee (Jesse 1	Holbrook, Atilla Cox	Lori A.	Feldman
and H.P. Montgomery) to purchase new jail. Lot 85 was purchased	ase a site for the d from Duvall (over)	40, Organization	D
^{36. Significance} One of Owenton's olde			
focal point of the courthouse		12/03	3. Staff Review
business district.		72. REFISION DOILES 4	State in the second
27. Source of Information National Registe	r form, 1977,		
Judge Horace Wes			

1 16 continued:

Sim it ...

1

windows above have grillwork and metal shutters. Rear facade has 6/6 double-hung windows with brick segmental arches and plain stone lug sills. Upper arched windows are shuttered. North facade has metal sheathed addition at lower story; three arched windows with grillwork above. The hip roof has overhanging eaves on brackets; the chimneys are corbeled brick. The front vestibule leads to the jailer's quarters below and the cells above. Interior woodwork appears to be intact. Lot is raised above street level; stone retaining wall on south side, iron fence in front.

25 continued: Artotainok Lencidal

> orariosticionas 200 220700

bad alar, an a

- 0m3

10 Ion ...

and Thomas for \$1000. In July of 1875, a contract was let for \$8,992 to build the jail--H.P. McDonald, a well-known architect from Louisville, was selected to design the building. The jail was completed in June of 1876 and was occupied immediately by the first jailer, J.E. Lineback. The Owen County jail was in use until recently; at the present time there are plans to adapt it for county offices and possibly a museum. The Owen County Jail has been listed on the National Register of Historic Places since 1977. All Lake

Lotter that the second

sut the the location of the second second

din . al antre of un b

i de la companya de l La companya de la comp stere solda torre . este a

rano, Jano, 7 Alta ostalo, 1971, 1972, 198

n an a' dàtha ann 1 a thaonn an taon 1 an Rinneol an amart a thuirte a rua a tha bha taois

and hereit as a second second Standard fictorest

And the second second

3.4 . 10

and the store of

s nature e ta

infor Etc. non .

Conta S

brite.

01.00 1 1102 3D+0

02:2C

and the second second

46

		Site No.	
1. Historic Name(s) IOOF Building		28. ADD/County NKADD/Owen	094
Original Owner IOOF Lodge	10 M	Commence and the SPA of the Manager and Pro-	G.I.S. Mod.
	Duthic Unhol-	29.1U.S.G.S. Quadrant (15'/75')	G.I.S. Mod.
Graceway Baptist Miss	sion' stery Shop	30. UTM Reference	
3. Location		1. M	
, 205-207 W. Seminary S	Street	Zone Easting	Northing
4. Owner's Name IOOF Lodge		31. Coordinate Accuracy	
5. Owner's Address			
137 W. Seminary, Ower	nton, Kentucky 40359		bject
6. Open to Public 7. Ownership			ructure ther
		33. National Register District Name:	
Yes X No Private C Local	State Federal	Central Owenton	Lul
8. Site Plan with North Arrow 9.	Architect/Builder	34. Significance of Evaluation	
		C	
	1898 ALS BL	35. Status Date	i <u></u>
jail	I. Style	National Landmark	
	A eclectic	National Register	
§	в. Ц	Kentucky Survey	
W. Seminerry 3	2. Original Use	Local Landmark	
W. Seminery	commercial E	HABS/HAER	
	church/business	36. Historic Theme	
	A. Condition	Primary architecture	E
	good B	Secondary	
	5. Stories. No. of	Other 37. Endangered	
lot 7-4 less than 1 acre N	2 story C		YesX
	7. Single Pile NAX	38. ATTACH PHOTO	No
businesses on lower and apts.	Double Pile		
above. Lower bays marked by acast iron pilasters; store-	8. Floor Plan	see also photos	5 Sand 6
front has been modernized	9. Structural Fabric	der and prace	
Upper story has 2/2 double-	brick ALCI B. L	A Difference in the second second	
	0. Decorative Fabric		
brick pilasters. Corbeled	Common Dona	T	
string course below cornice; cast iron cornice has brac-	B. L		
keted and paneled frieze.	shed/unknown		
Falce nediment shove comice	2 Foundation Material		artigent.
has "IOOF" and date of bldg.	brick w/ concrete G		Carlos Carlos
One opening in west facade,	3. Outbuildings		
remains of another building evident. East facade has 2/2		Roll No. 2	
double-hung windows w/ plain	4. Alterations Additions	Picture No.	
sills and lintels; firestair	Moved Wall Treatment	Direction from NE	
to upper story door.		39. Prepared by:	and the second
Built as business inves	tment by IOOF Lodge,	Lori A.	Feldman
rented as apartments and comm	lozoic (over)	40. Organization	
housed a feed store since the	TACO 2 (OVEL)	PNKADD	
(^{36. Significance} Late 19th century comm	ercial building	41. Date 12/83	
located in central business d	istrict and still		3. Statt Review
in active use, architectural	integrity intact.		
27. Source of Information	1001, Propola		
27. Source of Information Owen News, 2-14 Beverly; Jerry	Jones: Bill		
Henderson; Sanb			

crube white as

Con al.

Simpson's from 1920's through 1940's; then Bishop's from 1940's until 1980. The building also housed a restaurant, general store, and the Clover Farm Store. It is currently used by Ruth's Upholstery Shop and the Graceway Baptist Mission Church. The upstairs is used for storage.

eminant, Givenvon, Lontwork - 1986

Second in the second of the second se

1892

octootico

Com nere: all

actional longer

N.S.

1.105 10110

ordio

US

. 1.

1.5

. . . .

2.

1.00

Site No.

5

ON0-16

1. Historic Name(s) Kemper, Ransde	11, and Co. Drugstore	28. ADD/County NKADD/Owen
Original Owner D.B. Mefford	1 × 1	29. U.S.G.S. Quadrant (15'/75') G.I.S. M
2. Present Name	Ar itte at an almater	- Lu
4	s/Wash's Glass Service	30. UTM Reference
3. Location 167-169 W. Sem	inary Street '	
		Zone Easting Northin 31. Coordinate Accuracy
Grace Walker	(
5. Owner's Address Rt. 5. Owenton	, Kentucky 40359	32. Prehistoric Site Object
6. Open to Public 7. Ownership		Historic Site Structure
		Building Other 33. National Register District Name:
Yes X No Private P	Local State Federal	Central Owenton
8. Site Plan with North Arrow	9, Architect/Builder	34. Significance of Evaluation
W. Seminary		l
	10. Date с.1880,1920,51 в. [6]	35. Status Date National Landmark
3. Modicon	11. Style	National Landmark
DOI/OW000	& undetermined	Landmark Certificate
	B. 12. Original Use	Kentucky Survey
	o commercial E	Local Landmark
(13. Present Use commercial	HAB5/HAER
Horsee	14. Condition	Primary architecture C
10110	f good B	Secondary <u>COMMERCE</u>
lot 7-5 less than 1 a	15. Stories. No. of	37. Endangered
The second		YesNo
^{16. Description} Building damaged two fires; difficult to	1 in ^{17.} Single Pile NA_X	38. ATTACH PHOTO
determine original fabr		-
Lower has double stored	front,	an also aboto 3
with doors centered in		pee also photo 3
half (plan c. 1895, aft 1893 fire). Upper story	c had	-
balcony with two bays,	alu-	
minum siding (probably	C. B.	
1920, after 1919 fire). West facade shows evide		
of repair to brick, has	22. Foundation Material	The stand when the st
windows with plain sill		
and lintels. Full basen Rear facade has two-sto		2
balcony (c. 1920, per]	1925	Roll No. 2
Sanborn map).	Additions 🔀	Picture No. 6 7 Direction from NW, from SW
(Continue on Back)	Moved Wall Treatment	Direction IFOIL INW, IFOIL SW 39. Prepared by:
25. ristory Original building	dates to c. 1880, shows n 1883, D.B. Mefford sold	Lori A. Feldmar
the building to J.D. Ka	ale, who in turn sold it to	40. Organization
H.J. Kemper and R.S. He	earn in 1890. It has (over)	PNKADD
⁷⁶ Significance Late 19th centu	ury commercial building iness district and still	41. Date 12/83
in active use.	THESS GIBOLICO AND SOLLT	42. Revision Dates 43. Staff Review
	y tax records; Owen County	1
deed records; 1883 alma	anac map; Sanborn maps;	
1893 news article; J.B.	. Arnoid; rat worcout	

12:20

i lotta og been in the Walker family since 1918. Early Sanborn maps identify the western portion as a drugstore (1886, 1893, 1898, 1903, 1908 maps), with the eastern portion used for a barber shop, grocery, offices, and other commercial uses over the years. The building was badly damaged in the fire of 1893, and again in the fire of 1919, The majority of the rebuilding and remodeling seems to have been done in the 1920's after the last fire. The building is currently used for small business on the lower level, with apartments above.

States and the second states and

Man Inter and a start

e idition mad •t

Inte entire of the

.

" " Int

2 15 L, 3.8L, o

winnouter unt

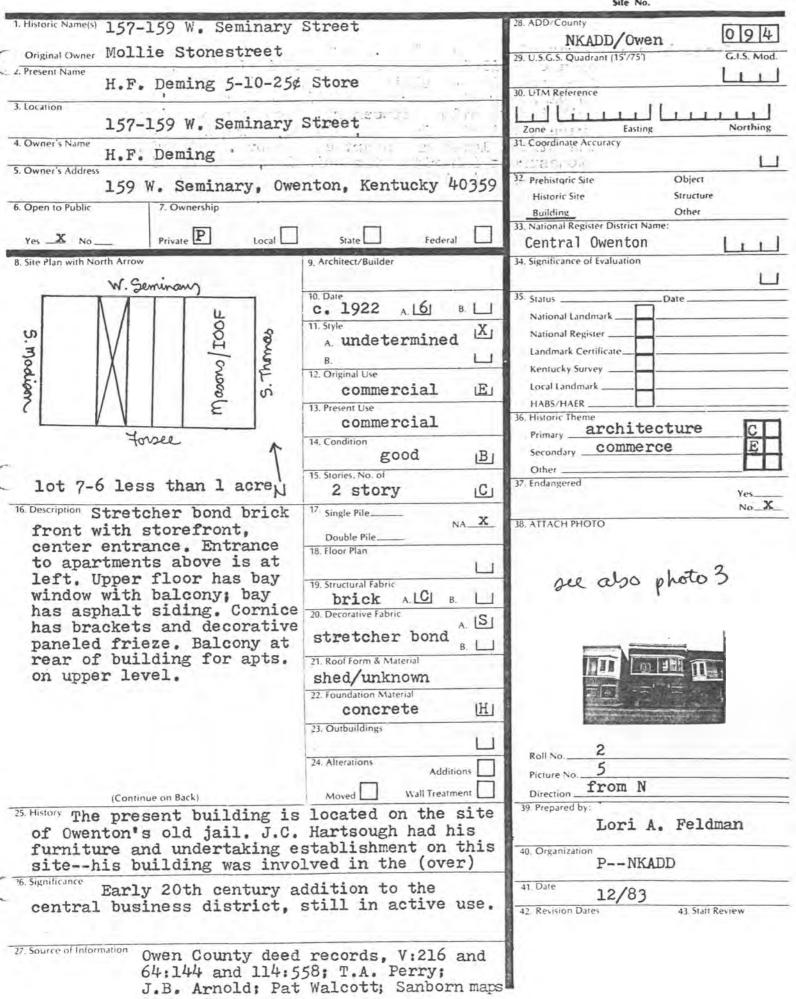
101101100

tor.

1.530 3

ONO-17

(4)



S. S. Aller

14

fires of 1893 and 1919. Hartsough sold the badly damaged building to Robert Shkolnik in 1920; he then sold it to Mollie Stonestreet in 1922. Either Shkolnik or Stonestreet demolished Hartsough's building sometime before Mrs. Stonestreet built the present building in 1922, with commercial space on the street level and apartments above. Catherine Stonestreet inherited the building, and sold it to H.F. Deming in 1969.

washing the share the sub-sub-sub-state of the state

o. 1922 5

unde terainch

rol ...eroial

Leione up

most S

2.60.

instruction Los

ieroi: ...n\i.prie

200

106417L ****

architecture c

·

(2.)

The NI Section

¥.

lot '- Less Jam 1 - 270

XX

1356

179115 0.5

researcher ; + incon

ta anter a part

2. A.S.

and the second

ONO-18 Site No.

111	the second se		28. ADD/County	
Historic Name(s)	Arnold Building		NKADD/Owen	094
	J.B. Arnold		29. L. S.G.S. Quadrant (15'/75')	G.I.S. Mo
Present Name	Kemper-Smither-Coate	s Furniture	A	Lu
Location	Vember-Sur mer-oog of	5 Fullit out c	30. LTM Reference	
. Localion	155 W. Seminary Stre	eet	Zone Easting	Northing
Owner's Name	J.B. Arnold		31. Coordinate Accuracy	
Owner's Address				L
	155 W. Seminary, Owe	enton, Kentucky 40359	32. Prehistoric Site Obje Historic Site Stru	ect
. Open to Public	7. Ownership		Building Oth	
Yes X No	Private P Local	State Federal	33. National Register District Name:	1
Site Plan with Nor	the second s	9, Architect/Builder	Central Owenton	
		g, Alemeer builder		L
	W. Seminary	10. Date	35 Status Date _	
		с. 1920 д. L61 В. L	National Landmark	
S. Madison	Mjaomo/IOOF S.Thomao	A. undetermined	National Register	****
§	X F	в. Ц	Landmark Certificate	
E.	A Star	12. Original Use commercial E	Local Landmark	
7	// 8 0.	13. Present Use	HABS/HAER	
		commercial	36. Historic Theme Primaryarchitecture	C
	forsee A	14. Condition	Secondary COMMERCE	E
	1	good B	Other	
1ot 7-7	less than 1 acre N	15. Stories. No. of 2 story	37. Endangered	Yes_
6. Description		17. Single Bile		No_
	Three-bay storefront	NAX	38. ATTACH PHOTO	
	ter entrance. First s stucco, now sided	Double Pile 18. Floor Plan		
	se stone. Second	L	and also who	to 3
story is	apartment; bay	19. Structural Fabric	pee also pho	
	ith balcony is	concreteA. E B. L		
	th vertical . Plain cornice.	false stone A. Q		0.01
Balcony		siding B L		
		21. Roof Form & Material		EF-
		22. Foundation Material		- 21
		concrete [H]		N
		23. Outbuildings	-	
		24. Alterations	Roll No. 2	~
		Additions	Picture No	
	(Continue on Back)	Moved Wall Treatment	Direction from N 39. Prepared by:	
5. History Bu	ilt by J.B. Arnold a	fter fire of 1919		1 4
destroye	d earlier building o	on site.	Lori A. Fe	aroman
			40. Organization PNKADD	
6. Significance	Early 20th century a	ddition to the	41 Date 30/90	4.5
central	business district. E	Carly example of	12/83	Staff Review
concrete	structure in Owento	m.	42, Kevision Dates 43.	Jian Keview
7. Source of Inform	ation T.D. Amerald. D.	+ wolcott.	1	
a source of more	J.B. Arnold; Pa	CO NOTCOOCT		
	1925 Sanborn In	surance map		

KENTUCKY	HISTORIC RESOURCES IN		ON0-19
1. Historic Name(s) Henry Block Original Owner Dr. D.S. Henry 2. Present Name	/Vermy Real	28. ADD/County NKADD/Owen 29. U.S.G.S. Quadrant (15'/75')	G.I.S. Mod.
Larry Tackett's Men 's Wear 3. Location 145-147 West Seminar 4. Owner's Name		30. LTM Reference Zone Easting 31. Coordinate Accuracy	Northing
5. Owner's Address 137 W. Seminary, Owe 6. Open to Public 7. Ownership	nton, Kentucky 40359	32 Prehistoric Site Historic Site Building	Object Structure Other
Yes X No Private C Local	State Federal	33. National Register District Name Central Owenton 34. Significance of Evaluation	<u> </u>
W. Servineus S. Moutout: S	10. Date 10. Date 11. Style A. eclectic B. 12. Original Use	35. Status	Date
	13. Present Use commercial commercial	Local Landmark HABS/HAER 36. Historic Theme Primary architec	
forsee lot 7-8, less than 1 acre	14. Condition good B 15. Stories, No. of 2 story C	Secondary COMMERCE Other 37. Endangered	Ves
^{16. Description} Two stores with apts. above. Storefronts on lower level have been modernized; iron pilasters and cornice dividing 1st and 2nd storie are still evident. Upper ha bay window with metal cres- ting; single and double	Double Pile 18. Floor Plan 19. Structural Fabric 19. Structural Fabric 19. Structural Fabric	38. ATTACH PHOTO Dee also p	hoto 3
windows with shouldered, pedimented window heads. Bracketed cornice has Greek wave frieze. Entrance to apartments, at right, has modern grillwork.	B. L		
(Continue on Back)	24. Alterations Additions X Moved Wall Treatment	Roll No. 2 Picture No. 3 Direction from	N N
25. History Originally McLear proper Hotel, destroyed in fire of bought property, built his and commercial)early in 1899	Henry Block (offices	10 Outeringing	. Feldman
^{76. Significance} Late 19th century co located in central business in active use.	ommercial building,	41. Date 12/83 42 Revision Dates	43. Staff Review
27. Source of Information Deed Book 44:26 Pat Walcott; 18 Owen News, Feb.	6; J.B. Arnold; 393 news article; 14, 1901; Sanborn		

1.- 1.

it to Smith and Dawson. The building was used for Dr. Henry's dental office, and later housed a drugstore. Currently, it is used for a clothing store and real estate office.

teorite version and this detail

LOOL TOOL

Sam P

13.33

and the sector and the sector

337 M. . Chanry, wanton, Kontucky 40350

o. 1993 .S collectic collectic

Trong S

D.M.

CO. 1011 30.09

: 0 10.

11. 1.01 (1.9.16)

. 5

. .

C. P. Start Strategy and Strategy

arol iteotarro oculorioe

1 11 11 11

181.01.0% ... Mit #

14

Callet '-t, less vist i dat

Cha Ma

U

ONO-20

1. Historic Name(s) Blue Front Ban	rgain Store	28. ADD/County NKADD/Owen 094
Original Owner, Masonic Lodge/	TOOF Lodge	29. U.S.C.S. Quadrant (15'/75') G.I.S. Mod
2. Present Name		
Town and, Count	try Department Store	30. UTM Reference
3 Location	1. 1. a. a.	L.H
137 West Semir	lary Street	Zone Easting Northing
4. Owner's Name IOOF Lodge		31. Coordinate Accuracy
5. Owner's Address		L
137 W. Seminar	cy, Owenton, Kentucky 40359	32. Prehistoric Site Object
6. Open to Public 7. Ownership		Historic Site Structure Building Other
		33. National Register District Name:
Yes X No Private	Local State Federal	Central Owenton
8. Site Plan with North Arrow	9. Architect/Builder	Central Owenton
W. Seminan		
	10. Date 1894 A. LJ B. LJ	35. Status Date
	11. Style	National Landmark
v \ /	A eclectic	National Register
3	§ B. L	Landmark Certificate
S. Madiom		Local Landmark
<u>§</u>	vi with lodge halls IF	HABS/HAER
	and lodge halls	36. Historic Theme Primary architecture
Forsee	14. Condition	commerce
	∫ good B	Secondary Commerce
	15. Stories. No. of	37. Endangered
lot 7-8 less than 1 a		Yes No_X
16. Description Dep t. store on		38. ATTACH PHOTO
level, lodge halls ab bay storefront divide	d hy Double Pile	
cast iron pilasters w		La late 3
thus leaf decoration.	Two 10 Security Sabrie	see also photo 3
entrances to store fl	anked brick AICLE II	
by windows; and center		
to lodge halls above. story has 7 bays divi	ded by common bond	
brick pilasters, Roun	d-headed Roof Form & Material	
windows have arches o	f rusti- shed/unknown	a contraction
cated brick, with key	22. Foundation Material	
Stone string course a level. Cornice has de	ntil guarante and	
trim. "IOOF" in cente	r of	
frieze, East facade	is of	Roll No. 2
common bond brick, wi	ndows Additions	Picture No. 2
are bricked in. (Continue on Back)	Moved Wall Treatment	Direction from N
25 History Original Masonic	Lodge destroyed in fire of	39. Prepared by:
1803. Magons invited	TOOF to build on their land	Lori A. Feldman
built 1894). Lower le	(ref. DB44:26 says lodge vel rented for (over)	40. Organization PNKADD
36. Significance Major late 19th	century addition to the	41. Date 10/92
central business dist	rict, still in active use	42. Revision Dates 43. Staff Review
as commercial buildin	g and lodge hall.	43, Statt Review
27. Source of Information Doed Bo	ok 44:26; news article of	8
Deed Bo	wen News Feb. 14, 1901;	
J.B. Ar	nold; Bill Henderson;	
Det Wel	antt. Sanhorn mang	

the iteration - 111 A. C. A. C. A.

03- .

commercial purposes, has always housed a department store. Best known was the Blue Front Bargain Store, which took residence in 1899 and remained for many years. Later the Owenton Department Store; currently Town and Country Department Store. Masons and IOOF still share upper level for lodge halls.

- This section, includes which it is

STREET CONTRACTOR STREET 11.122 ----

oliconios

ties a boild a

71.20 Mg L.

0.1.50

in interior

. 15 1 . 1

. . . .

00 1.02000

the state of the

See El

A Link of tol KUL?

1394

11 × 11 + 1 + 1 + 1

121 12

11 man 1 cada aven 5-

A second sec second sec

ź

1.2.

1211

35

the shore of the .?!

ttåsla fills und such

1000 - Ottalie 2011 14 - Ottalie 100 Mars, - 100, 102 - 1

allando a sinco a la nom Allando a sinco a la nom Allando a sinco a sinco

this is accurate a a state of fraction in the tended of a shift to a state of the sould charter in the state of the state were worth in the tender. I

constantion repoint a lifetime.com repoint and lifetime.com in the state of the second repoint and lifetime.com

KENTUCKY HISTORIC RESOURCES INVENTORY ON0-21 Site No. 28. ADD/County 1. Historic Name(s) 133-135 West Seminary Street 094 NKADD/Owen Lindsey & Botts, Lawyers/Dr. R.W. Birchett Original Owner 29. U.S.G.S. Quadrant (15'/75') G.I.S. Mod. 2. Present Name 1 Simpson & Kelly Drugstore/P. Soliman, M.D. office 30. UTM Reference 3. Location 133-135 W. Seminary Street Northing Easting Zone 31. Coordinate Accuracy 4 Owner's Name Ed Kelly 1 1 5. Owner's Address 32. Prehistoric Site Object Greenacres, Owenton, Kentucky 40359 Historic Site Structure 6. Open to Public 7. Ownership Other Building 13 33. National Register District Name: Private P Yes X No Local State Federal Central Owenton 34. Significance of Evaluation 8. Site Plan with North Arrow 9. Architect/Builder W. Seminou 10. Date 35. Status . Date. A.151 B. Bank c. 1895 National Landmark Blokg. 11. Style XI National Register main S. Thomas A undetermined Not. Landmark Certificate. R 1 1 Kentucky Survey formero' 12. Original Use Nor S Local Landmark commercial EI HABS/HAER 13. Present Use 36. Historic Theme commercial architecture C Primary . 14. Condition forsee commerce E Secondary good BI lots 7-9,10 Other 15. Stories, No. of less than 1 acre 37. Endangered CI 2 story Yes х No. 16. Description Front facade of smooth 17. Single Pile. NA X 38. ATTACH PHOTO and rusticated stretcher bond Double Pile Entrance to apts. above is 18, Floor Plan see also photo 2 at left. New storefront. Re-maining lower windows have 19. Structural Fabric plain sills and brick seg-A.LCI brick 1 Β. mental arches. 6 large and 20. Decorative Fabric stretcher bond [S] 1 small window above are BEEI circular headed w/ rustica-. common bond ted arched surrounds. Simple 21. Roof Form & Material °660 NAN cornice with dentil trim, shed/unknown brick parapet above. Lower 22. Foundation Material interior has been modernized quarried limest. [B] and cut through. Apts. and 23. Outbuildings office space above. West 1 Roll No .. facade is common bond with 24. Alterations Additions X 20 segmental arched openings. Picture No., from N Wall Treatment Direction . Moved (Continue on Back) 39. Prepared by: 25. History Built as two separate buildings with common fire wall, after fire of 1893 destroyed frame Lori A. Feldman building on site. Dr. R.W. Birchett built part 40. Organization near alley for his own office; several (over) P--NKADD Late 19th century office addition to %. Significance 41. Date 12/83 central business district, still in active use. 42. Revision Dates 43. Staff Review 27. Source of Information Owen County deed records; news article 1893; J.B. Arnold; Lillian Kemper; Ed Kelly; Pat Walcott

[:-- ..

1 1 Th

11

.2.

other owners after he sold it in 1910; Dr. K.S. McBee had his office there from 1930 until 1974, when acquired by Ed Kelly. Currently used by Dr. P. Soliman, M.D. for office. Eastern part built by Lindsey and Botts, lawyers, for their offices. Later Randsdell and Vallandingham Drugstore. Ed Kelly acquired this portion in 1960's. Only other party to own both portions besides Ed Kelly was Frank Fullilove, during early part of ... the century, possibly responsible for the remodeling of the common front facade of both buildings.

and the second s

o. 1895

undetter im

le torco.como o

Colore cos

110 / 11

0:0

Summer ED

ndu dinê a. Bi a sîr li Comrîne e e

1 01135 A

The state of the state of the

mours poli Sattabo a

tiget , e see t be

stadod and n

19435 17

:):---

Jours Wiend - J & DEF-FUE

- 24 1

intral:

1. 14 5

100

- ... wen

in the second

E. D. V.

udaite Párenis na Adr

1. P. 1. T. ..

olonia - linear vi anno 1944 - Anno - Anno - Anno 1944 - Anno - Anno - Anno

the proje many and the same

the state of the arts

- I the provide a form

5 12 . Stable

1 . T 22

.o. . ortherests we . . This

itoria internetionation

in.

- rm in

. . . .

fittership.

1 1 1 1 1

are flooring. 0020 2.00

	KENTUCKY	HISTORIC RESOURCES	INVENTORY Site No.	0N0-22
Original Owner Farmer	rs' National Ba rs' National Ba Ll's Florist Sh	nk, Inc.	28. ADD/County NKADD/Owen 29. U.S.G.S. Quadrant (15'/75') 30. UTM Reference	094 G.I.S. Mod.
4. Owner's Name Ed Kel	est Seminary St	creet	Zone Easting 31. Coordinate Accuracy	Northing
6. Open to Public	Acres, Owenton, 7. Ownership Private P Local	Kentucky 40359	32. Prehistoric Site Historic Site Building 33. National Register District Nam Central Owenton	Object Structure Other ne:
16. Description Small I story brick. storefront has nized, but recast iron pil course divide has two circu dows with how rative cornic plain frieze, finials. Inter bank vault. I empty, has be apartments. T has been painted (Continue 25. History Present or not on almans c. 1965, when Since then, V	s than 1 acreN s than 1 acreN talianate two- Original 3-bay as been moder- tains original asters. String s floors. Upper lar headed wir of molds. Deco- te with bracket and corner erior retains Upstairs now ben offices and the brick front the offices and the brick front the brick front front the brick front front the brick front front the brick front	A. Italianate B. L 12. Original Use bank L 13. Present Use commercial 14. Condition good L 15. Stories. No. of 2 story L 16. Stories. No. of 2 story L 17. Single Pile Double Pile 18. Floor Plan 19. Structural Fabric 19. Structural Fabric 20. Decorative Fabric A. L 20. Decorative Fabric A. L 21. Roof Form & Material shed/unknown 22. Foundation Material brick 23. Outbuildings 24. Alterations Moved Wall Treatment Cance map of 1886, Used as bank unti First National Bank	EI National Landmark Landmark Certificate Local Landmark Certificate E Local Landmark E Local Landmark B ABS/HAER 36. Historic Theme Primary <u>architec</u> Secondary COM Other 37. Endangered 38. ATTACH PHOTO QLL QLL QLL QLL G E G G Roll No Picture No Picture No Direction 10. Organization PNR	N A. Feldman
Owenton's eau re-use. 27. Source of Information Se ne Fo	rly bank build: anborn Insuran	ce map, 1886; 893; Owen News,	41. Date 12/85 42. Revision Dates	3 43. Statt Review

Site No.

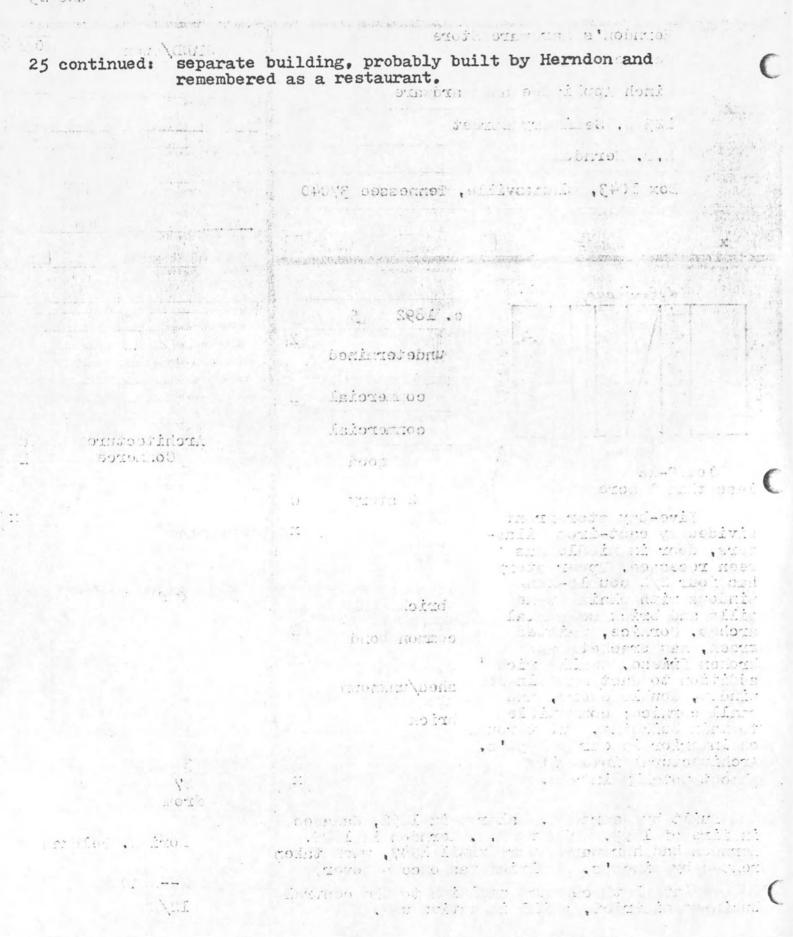
(10)

ONO-23

1. Historic Name(s) Herndon's Hardware Sto		28. ADD/County NKADD/Owen	094
Original Owner George F. Waldrop		29. U.S.G.S. Quadrant (15'/75')	G.I.S. Mod.
2. Present Name Minch Appliance and Ha	rdware	30. UTM Reference	LLL
3. Location 123 W. Seminary Street		ساليسبالي	Northing
4. Owner's Name H.T. Herndon		Zone Easting 31. Coordinate Accuracy	Northing
5. Owner's Address		1	L
Box 1043, Clarksville,	Tennessee 37040	32. Prehistoric Site Object	
6. Open to Public 7. Ownership		Historic Site Structure Building Other	e
		33. National Register District Name:	
Yes X No Private P Local	State Federal	Central Owenton	LLL
8. Site Plan with North Arrow 9, A	Architect/Builder	34. Significance of Evaluation	
W. Seminary			L
10.	. 1892 A. 15 B. L	35. Status Date	
	C. 1	National Landmark	
E & // F N	A undetermined	National Register	
ALS Not	8.	Landmark Certificate	
S. Mour Bloby. B.	Original Use commercial [E]	Local Landmark	
8 2// 8	Present Use	HABS/HAER	
	commercial	36 Historic Iheme	Lat
here and a second secon	Condition	Primary Architecture Commerce	E
	good B	set ondary	
load them 1 0000	Stories, No. of	Other 37. Endangered	
N	2 story LC	J. Chungered	Yes
	Single Pile NAX	38. ATTACH PHOTO	No_X
divided by cast-iron pilas-	Double Pile	Sa. ATTACHTHOTO	
ters, door in middle has been recessed. Upper story	Floor Plan		
had four 2/2 double-hung		pee also photo à	2
windows with plain stone	Structural Fabric brick A. C. B. L.	get and proces	
sills and brick segmental		1	
arches. Cornice, painted	common bond		
green, has brackets and broken frieze. Small brick	لنــــــــــــــــــــــــــــــــــــ	the second	0
addition to east has single	shed/unknown	W DE HELL	Ē.
	Foundation Material		
small cornice: compatible	brick IG		E C
to main building. Cut through	Outbuildings		
on interior in early 1950's. Architectural integrity		Roll No. 3	
almost totally intact.	Alterations Additions	Picture No. 27	
	Moved Wall Treatment	Direction from N	
(Continue on Back) 25. History Built by George F. Waldrop	INDVED	39. Prepared by:	
in fire of 1893. Sold to H.T.	Herndon in 1895.	Lori A. Feld	Iman
Herndon had hardware store unt	il 1947, when store	40. Organization	
rented by Minch's. Addition wa	is once a (over)	PNKADD	
36. Significance Late 19th century addit	ion to the central		
business district, still in ac	tive use.	12/0)	Review
		73.000	
27. Source of Information News article of 18	203. Owen News	1	
Feb. 14, 1901; Mar	ie Minch:		
J.B. Arnold; Pat V	Alcott; DB 40:420;	20 C	

88-000

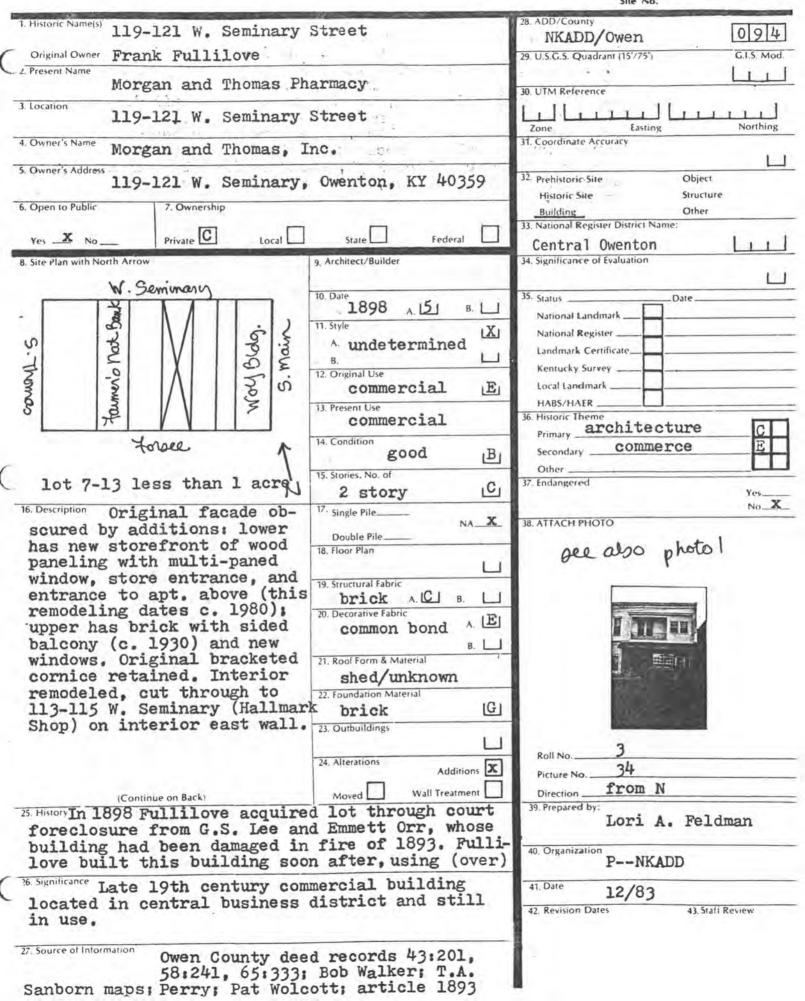
OF



Site No.

(11)

ON0-24



-

arronitteorum commetre

See.

: 0'0.

part of the building for his jewelry shop and renting part of it as a harness and buggy shop. Fullilove sold it to S.T. Ball in 1915; during this time the harness and buggy shop was run by Charles Marshall. Ball sold it to John Douglas in 1918; Douglas rented the building to an undertaking and furniture establishment. Douglas sold to W.W. Kemper in 1922. Remembered as a beer garden run by Walter Brock during the early 1930's. Has been pharmacy since 1937, when acquired by Morgan. Currently pharmacy below, upper apartment used for storage.

- Friday

lot this is a last of

sorta by addition (loads) har lowsstore roll of too ta line title alti-rule vinding riche entrance, line entrance to a t, slove fil

1.0 - 1. . o coide 1. 11 co. 91

1017 III ABS Sold String Constraint SELCO O, STRING STRING Mint III String String String Oranizer Potel Constraint String Store

roll die er frin . o 115-115 - to the alligner

tore fra the Manual and

win success Indiate

1695

1078 3

20 120

o tree

induction of the state of the second se

stell the sets o remotel i faint in o static s shatshot a still

7 blogs pour 6 status

.

LAND S. 2000 Marshall Marshall Marshall - 1

. . 1º C.

COLLED COLLENDO

anoq/to materia

undeter Sheed

Iciene moo

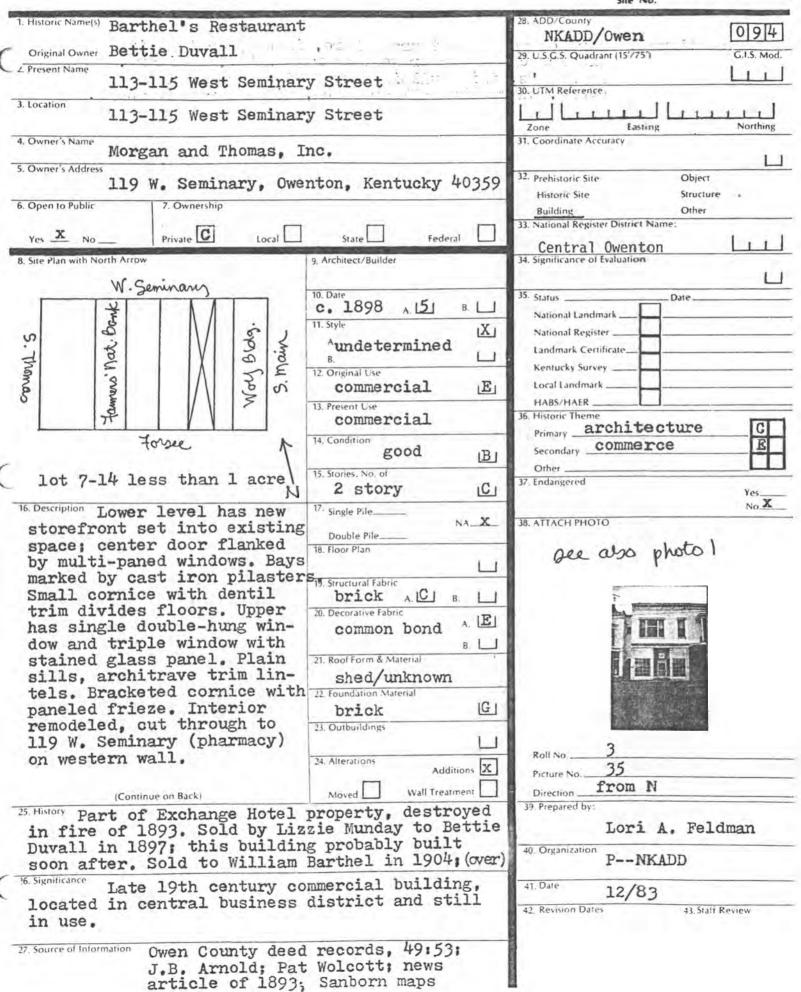
Cometro in 1

SALAS AND

Site No.

(12)

ON0-25



25. -25 and the state of an analytick that francesta e' foitras 2.00 Barthel ran a restaurant here, in conjunction with 25 continued: his ice cream parlor next door at 107 W. Seminary. In 1950's, this building housed the Western Auto store. Currently Hallmark Shop, with apartment above. 117-117 eet o inary Street OTTAN AND IN MARY MARY 110 ... Jeninery, Owenton, Lenkwoly 40359 1 X The second s つい は、 いう いう かがえ かいれい いう 記録書 ないかい paras - are all 2. 898£ .o X undetermined l'armanno ou Compercial. arcistecture 2 00100100 21 5007 . ct 7-10 lea. han 1 WE SALE wer level ico rations set into mictine southelt wook water com diamed ays. . evolato fres-Atilda a aristacii nori tron tibetra Stine drive soirroo ifam uri e': tor .stolin ebittle attai CON 100 100 100 dette va fridle ilder ofth 1- min : "ec./uning 's chia wilmon wasars .sia anelet pieze. in her reaction of the second se . They experied to produce reducered. Led . Recent reduced undon ilo della Aj ad all'as antita d Ca. 50 Non all dear white lite the ister of . e. (* ten : (1.1.1. Solimo as 1 05 1 101 Dain telezaries en trata i sta soorden in eenstele en inne detroeendie eens

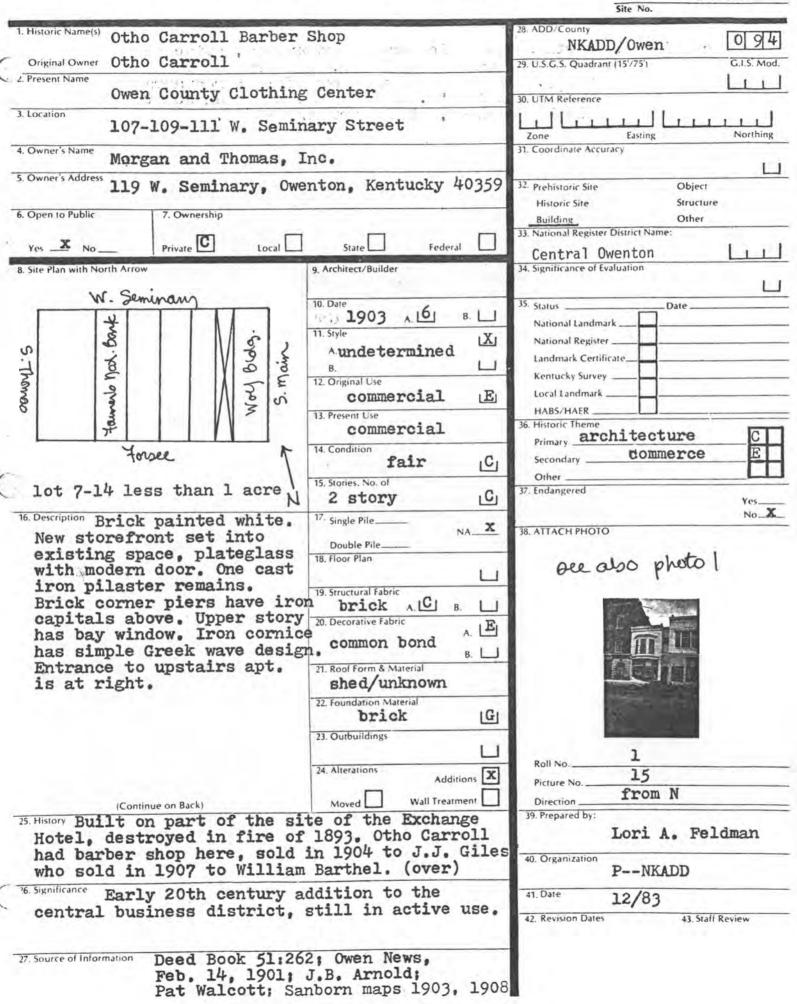
12

Vinto V

t Curla "component bos Martingator data a component

(13)

ON0-26



: ...

Barthel had an ice cream parlor here, attached to his restaurant at 115 W. Seminary (to the west). Remembered as the Kozy Kitchen restaurant during the 1950°s. Now used for the Owen County Clothing Center, with apartments above.

c. 19 3

Sauternines

conservei -1

tain

--

correr loo

3 12

119 . Jochney, writen, entucil 2035

en en Eloren O adta

DOL TIME IN THIS SHALL INC.

Section - 1993

10200 1 mil 101 1 101 101

à.

The second s

e roht to ot une **o**or ence

% interpretation of the second s

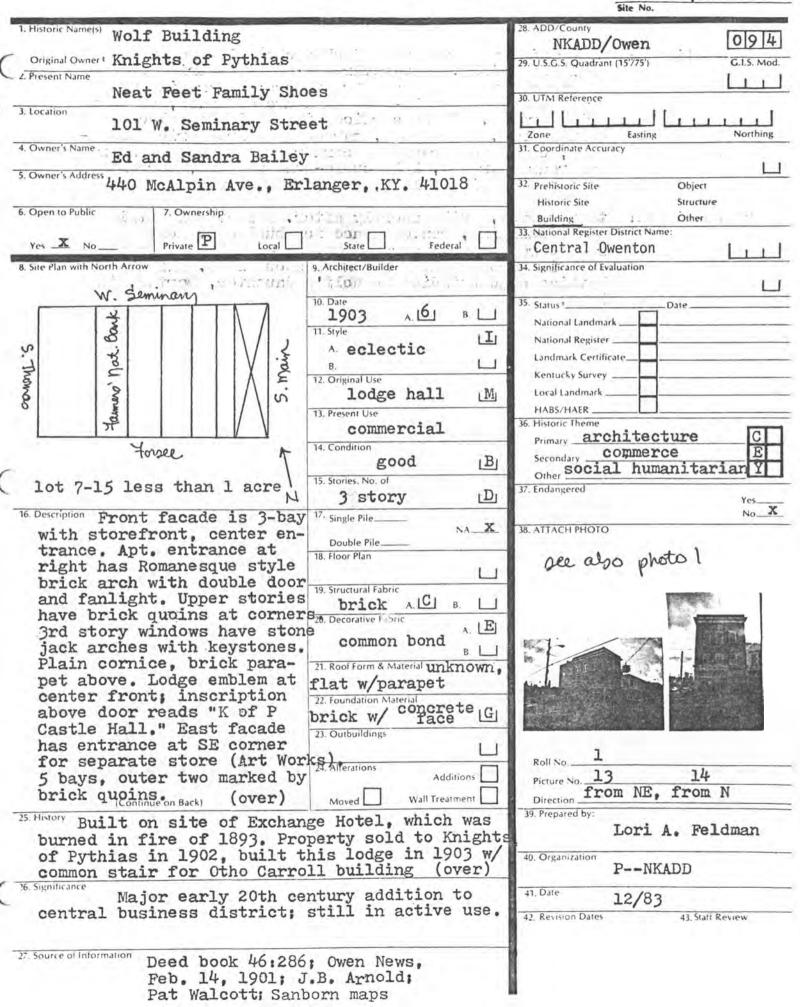
isto consets ford inded for listo end is sublyr, soon oos in had s strong, soon oos in had s in the strong crist, Sobre est to trateine f Sobre est to trateine f istor strong, soon oo

10 14:1

Silv of sort of the live of the later. A feel, control in sint of the live, the later. head in the silve first in in 100 the second in the live of the live first in the live (control live of the live of the solution to the second lowelness in the solution to control.

• • • • • • • • • • •

ONO-27



7: - . 7

Upper windows have stone jack arches with keystones, plain lug sills. Center three bays have string course of stone between 2nd and 3rd floors; upper windows are double 1/1 double-hung with arched heads, set into brick arches. Simple cornice with modillion blocks and dentil trim. Storefront, marked by paired brick pilasters, continues around NE corner, South facade (rear) has rear entrance, 1/1 double-hung windows. Currently business on first floor, apartments .above.

this in the

terfait the same of the

tith eforetrouid, cell in enaffite orecentroi and shifte

bri rent vich den hollen bri rent tich den hollen en ritt t. 'ere rite' entra o e e urb.

- · · · · · · · . nem i dati substanti o

· · · · · · · · · · · ·

. .

10.1

0.7

25 continued:

in the stiller. ONT DISTORTO

· · · · · · · · ·

ooinl in anti-anto

to the west, built shortly after. Knights of Pythias owned building, rented space for business. Most remembered was restaurant run by Ike Wolf, who used building from about 1910 until about 1960. Knights of Pythias sold building to Wolf's daughter, Bertha, in 1934.

eclectic.

Lad orboli

cont erote a

tron al

raos 1.

09

0 ...

1702/10100

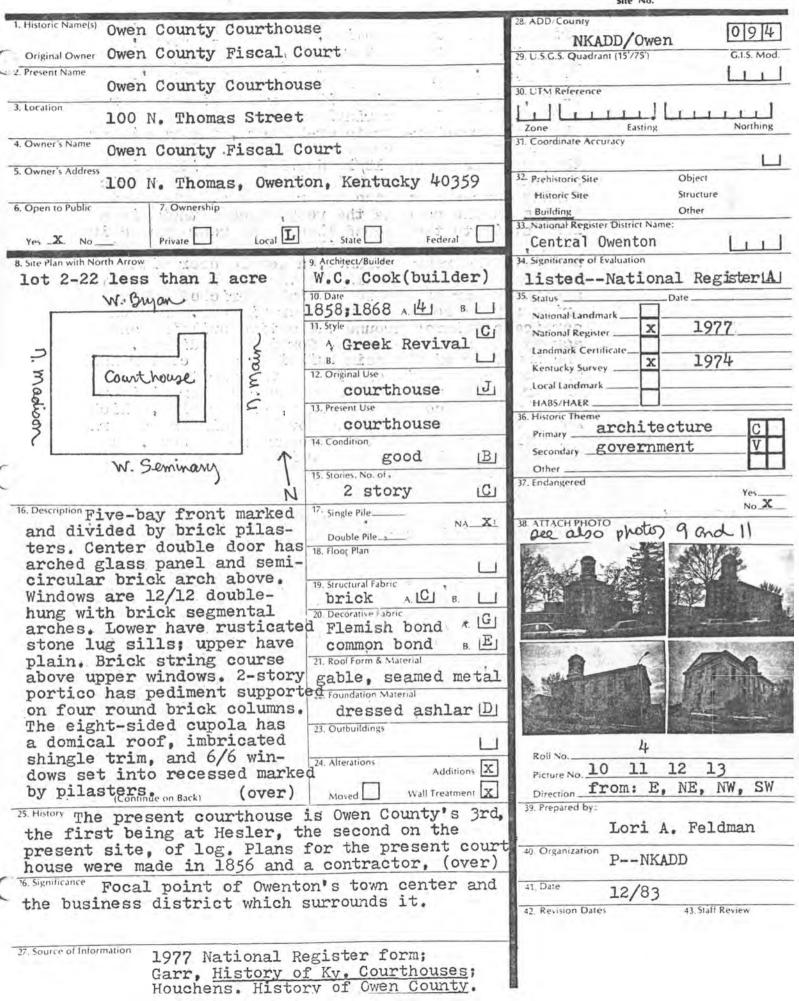
1 . 1.

the states

where it filts prote a the state to a so

. . . .

ONO-47 Site No.



(15)

Spine 1 .

16 continued:

The flanking wings (added 1868) are one story. brick on ashlar foundation. Windows are 12/12; ALL NO DE the double doors have transoms, and steps leading up to them. The ends of both wings are blind, with windows front and rear. The west facade is 7-bay, divided by brick pilasters. Unlike the front facade, which is a variation of the Flemish bond (header-stretcher-stretcher-header), the remainder of the building is common bond brick. Windows on the west facade are 12/12 double-hung with brick segmental arches and plain sills. There is a brick string course above the upper windows. The east facade is the same as the west, except there is a fire stair to the second floor. The rear facade is 3-bay, divided by brick pilasters. A double stair leads to the rear entrance, a double door with Kulhing Encloted -- transom. Windows are 12/12; the lower have shutters and the upper middle is partially bricked over. Brick string course above upper windows. The box cornice continues around the entire building and across the rear gable end, forming a pediment. The interior of the main building has a center hall with offices to either side on the first floor. The front lobby/vestibule has benches for visitors and the entrances to the wings, either side, which house offices as well. The double stair has a turned rt. dobitiorie balustrade and leads to the court room above. The Courthouse is located on a raised square area which has been landscaped. 2013 -

25 continued: Set 1 Mar

J CONCLEMENTO

29777

W.C. Cook, was engaged. Work was completed in 1858. During the Civil War, the building was used as a barracks by Union troops. The wings were added in 1868. There have been a number of small alterations over the years, such as the addition of restrooms and other modern improvements in 1930; repairs to the windows after a tornado in 1973; replacement of the outside doors in 1974; and the exterior white paint which was done in 1976. The courthouse is still in active use, and retains much of its original integrity inside and outside. The Owen County Courthouse has been listed on the National Register of Historic Places since 1977.

 $k_{i} < \gamma_{i}$

3.5

ONO-46 Site No.

1. Historic Name(s) Fullilove Building		28. ADD/County
Original Owner Frank Fullilove		NKADD/Owen 019
2. Present Name		
Ransdell Insurance/Gerald T.	Kemper, Attorney	30. UTM Reference
3. Location 105 N. Thomas Street	t i	Zone Easting Northin
4. Owner's Name Jerry Kistner and Ge	erald Kemper	31. Coordinate Accuracy
5. Owner's Address		32. Prehistoric Site Object
Rt. 2, New Liberty, KY / Rt.	. 3, Monterey, KY	Historic Site Structure
6. Open to Public 7. Ownership		Building Other 33. National Register District Name:
Yes X No Private P Local	State Federal	
8. Site Plan with North Arrow	9. Architect/Builder	Central Owenton
W. Bryan		1
	10. Date	35. Status Date
1st nat Bank	с. 1910-156 в. Ц	National Landmark
	A. undetermined	National Register
h. Thank lot 2-17 less than l acre	в.	Landmark Certificate
E less than	12. Original Use	Kentucky Survey
3 lacre	commercial E	HABS/HAER
00	13. Present Use commercial	36. Historic Theme architecture C
	14. Condition	Tranary
1	good (B)	Secondary
W. Seminary	15. Stories. No. of	Other
N	2 story C	YesNo
16. Description Original storefront	17. Single Pile NA_X_	38. ATTACH PHOTO
has door at right for lower level; new door at left	Double Pile	1 1.7.10
leads to upper story. Upper	18. Floor Plan	see also photo 10
story has bay and balcony	19. Structural Fabric	
with aluminum siding. Small	brick ALC B.	
bay on upper south facade. Originally commercial on	20. Decorative Fabric stretcher bond A. S	An Same
lower level with apartments		
above. Now offices on both	21. Roof Form & Material	The set
floors. Interior remodeled.	flat/unknown	
	22. Foundation Material	a martine a
	23. Outbuildings	
		Boll No. 4
	24. Alterations Additions	Picture No. 14
(Continue on Back)	Moved Wall Treatment	Direction from W
25. History Built by Frank Fullilor	INIOVED	39. Prepared by:
destroyed entire block. Full business here.	Lilove had his jewelry	40. Organization
BANGTION TOTAL		PNKADD
76. Significance Early 20th century	commercial addition	41. Date 12/83
to the central business dist	trict.	42. Revision Dates 43. Staff Review
27. Source of Information Owen County tax	records	
T.A. Perry; J.I	B. Arnold;	
Transis Devenly	r: Pat Wolcott;	

 $\mu \eta$ KENTUCKY HISTORIC RESOURCES INVENTORY ON0-45 Site No. 28. ADD/County 1. Historic Name(s) Charles Marshall Ford Dealership 094 NKADD/Owen Original Owner Charles Marshall 29. U.S.G.S. Quadrant (15'/75') G.1.5. Mod. 1 1 AA Food Market 30. UTM Reference 1 1 1 11 111 N. Thomas Street Northing Zone Easting 31. Coordinate Accuracy Glen Waldrop and Howard Bishop 40359 32. Prehistoric Site Object 412 Roland Ave., Owenton & Highway 22, Owenton Structure Historic Site 7. Ownership Other Building 33. National Register District Name: Private P Local Federal State Central Owenton 1.1 34. Significance of Evaluation 8. Site Plan with North Arrow 9 Architect/Builder W. Bryan 10. Date 35. Status . Date c. 1910-15 161 B. [] National Landmark 1st Nat. Bank 11. Style XI National Register A undetermined Landmark Certificate_ 11 R lot 2-16 Kentucky Surves 12. Original Use less than Local Landmark EI commercial 4 1 acre HABS/HAER 13. Present Use 36. Historic Theme Primary architecture vacant C 14. Condition Secondary Commerce F BI good Other W. Seminarin 15. Stories, No. of 37 Endangered 2 stories CI Yes. No X 16. Description New storefront of 17. Single Pile. NA X 38. ATTACH PHOTO stretcher bond brick with Double Pile. plate glass and modern door. 18. Floor Plan Older entrance to upper Dee also photos 8 and 10 story is at left. Stories 19. Structural Fabric divided by pent roof with ALCI B. brick 1 1 shakes. Upper story has 20. Decorative Fabric COMMON bond AEI three 1/1 double-hung windows with plain stone sills stretcher bond B. SI and brick segmental arches. 21. Roof Form & Material Corbeled brick string course flat/unknown below parapet. Brick has 22. Foundation Material been painted. IH I concrete 23. Outbuildings Roll No. 24. Alterations Picture No. 31 Additions X from W Wall Treatment Direction . Moved (Continue on Back) 39. Prepared by: 25. History Built by Charles Marshall for Owenton's Lori A. Feldman first Ford dealership. Offices and parts store in this building; car lot behind stretched from 40. Organization P--NKADD rear of building to Main Street. 47. Date Early 20th century addition to the 12/83

42. Revision Dates

43. Staff Review

central business district.

27. Source of Information

26. Significance

Present Name

4. Owner's Name

5. Owner's Address

6. Open to Public

n. Thomas

Yes No X

3. Location

Owen County tax records; T.A. Perry; Sanborn maps

ONO-44

1. Historic Name(s)	First National Bank	9	28. ADD/County NKADD/Ow	en 094
Original Owner'		Rt	29. U.S.G.S. Quadrant (15'/7	5') G.I.S. Mod.
2. Present Name	First Farmers' Bank	and Truct Co		
	FIrst Farmers bank	and Hust Co.	30. UTM Reference	
3. Location	127 N. Thomas Street		ting Northing	
4. Owner's Name	First Farmers' Bank	and Trust Co.	31. Coordinate Accuracy	1.1
5. Owner's Address	127 N. Thomas St., 0	wanton Ky 10350	32. Prehistoric Site	Object
		Historic Site	Structure	
6. Open to Public	7. Ownership		Building 0110	Other
Yes X No		State Federal	33. National Register District	
8. Site Plan with North	and a second	9. Architect/Builder	Central Owent	
			h in the south	11
N N	v. sugar	10 02/0	35. Status	Date
	C2: 2 G11 1 1 1 1 2 2 2 2	1909 A.6 B.L		
	Cild the shift of	11, Style	National Register	
J. Thomas		A eclectic	Landmark Certificate	
7-	lot 2-15	B. L 12. Original Use	Kentucky Survey	
3	less than		E Local Landmark	
8	l acre	13. Present Use	HABS/HAER	
		bank	36. Historic Theme Primary archit	ecture C
		14. Condition		erce E
_		good 1	B Secondary	
(W. Seminary	15. Stories. No. of	Other 37. Endangered	
2	, N		S S7. Endangered	Yes
	riginal entrance was	17. Single Pile NA	X 38. ATTACH PHOTO	140_00
at corner	r, flanked by stone	Double Pile		
pilasters	s supporting pedimen til trim. Now window	18. Floor Plan		
	ill below. First	19. Structural Fabric brick		Lato Said 10
	ed with stone, uppe	E gel aso p	hotos 8 and 10	
is strete	ther hond brick. All	20. Decorative Fabric		
has been	lightly stuccoed an	stone facing	2	
painted.	Front facade on N.	H M		
Thomas ha	as new entrance (for window) with modern	flat/unknown	Den al	A SECTION A
door. Ren	mainder of facade ha			Land Land Land Land Land
plate gla	ass and metal infill	. concrete	H	initial and the second s
Main entr	rance has stone labe	23. Outbuildings		
mold with	h keystone; small do	24. Alterations	Boll No. 3	
at lar ri	ight has stone jack h keystone. String	X Picture No. 32	33	
course di	ivides stories. (ove		W, from NE	
			39. Prepared by:	
in north	lt for First Nationa ern portion of build	ling onlysouthern	Lor	i A. Feldman
nart had	separate entrance a	40 Organization		
commercia	al use. Remembered a	s location of (over	r) P	NKADD
C	Major early 20th cen		ha II Data	100
central 1	business district, s	41. Date 12/	43, Staff Review	
COLLOR CLA			42. Revision Dates	13. Juli Keview
27. Source of Inform	FILSU NAULUNAL	Bank;		
	T.A. Perry; Fra Pat Wolcott; Sar	nborn mans		
	IGO HOLGOUN DAI	and a set and a		

Alt - and

1.8;

Upper story of N. Thomas facade divided into three. bays by brick pilasters with stylized Ionic capitals. Windows have jack arches with keystones. Parapet with curvilinear frontispiece above cornice, with dentils and egg and dart trim. North facade has four large windows with label molds on lower level. Upper windows have jack arches with keystones. Small office at NE corner has original storefront. String, course divides stories; plain parapet. Rear facade blind on lower level, upper has windows and door reached by firestair. Remodeled interior and exterior c. 1965--interior cut through and enlarged to accomodate bank offices, front door moved from corner and N. Thomas storefront changed.

25 continued:

J.W. Smith drugstore; later was a clothing store. When First National merged with Farmers' Bank in 1965 to become First Farmers', the building was remodeled and the southern portion was no longer rented out. Currently one single space with banking facilities to north and bank officers' space to south.

STR.

: mad

Eno.

. 01117

vernite S.

00000 10

Lot 1-1 dol 1992 to 1992

19406 L

trininal cuttrator cap

store lace viti conte, the conce

and resorante has theory without a said

(a) still inter the line is the isotropy to be interested and the second se

control of a control of the control of the the the control of the control of

part of an and the second opene by 100 June in the in initianal and the store in . onthe Link of 100

paint . Contilened of . stone . of. Thorry the new chiltheres St. มหาราชการสุดที่ไป และการสาว เปลี่น้ำ และการไม่สุดการการไป

st o mer, flamter to the the line maintaingue age sail wells of the lite still forth , where ffint

is choicer bonn intel.

r wron'n couliens , roon Lik Andressie auch der L

the set and set of the the set area . e. areas at in 1912

it is the second s

the should be build a store

1. 1. 1. 1

architeettere 001011.01

L. COLL W LOCA .B. S. Lor ... Main

ONO-50

Historic Name(s) Peoples Bank			NKADD/Owen	NKADD/Owen	
Original Owner	Peoples Bank	the state of the s	29. U.S.G.S. Quadrant (15'/75')	G.I.S. Mod	
2. Present Name	114 W. Bryan Street		The same that	11	
3. Location		and a second sec	30. UTM Reference		
3. Location 114 W. Bryan Street		a set and the set	باليتبينالي	1 1 1 1 1 Northing	
4. Owner's Name		A CONTRACTOR OF CONTRACTOR	Zone Contract Easting 31. Coordinate Accuracy	Northing	
Charles Carter			a dila	- L	
5. Owner's Address	303 N. Adams St O	wenton. KY 40359	32. Prehistoric Site O	bject	
303 N. Adams St., Owenton, KY 40359 6. Open to Public 7. Ownership				ructure	
b. Open to Public	v. Ownership		Building O 33. National Register District Name:	ther	
Yes X No_	Private P Local	State Federal	 Detected to All Second to All S	Lit	
8. Site Plan with Nor	h Arrow	9, Architect/Builder	Central Owenton 34. Significance of Evaluation		
	lot 2-14 less than 1 acre	the water the	1 mild 1+2	L	
1_1	tess man i acre	10. Date	35. Status Date		
7.5		1902 <u>А. (6)</u> В. () 11. Style	National Landmark		
Thomas	\mathbf{X}	A. undetermined X	National Register		
3	\wedge	в. Ц	Landmark Certificate		
34		12. Original Use bank 1E1	Kentucky Survey		
	Not Barrow	13. Present Use	HABS/HAER		
	W. Bryan	commercial	36. Historic Theme		
		14. Condition	Primary architectur	E	
	~	good B	Secondary		
	N.	15. Stories. No. of	Other 37. Endangered		
16 Description -	N	2 story/basement C		YesX	
dimided	ont facade is 3-bay by brick pilasters	17. Single Pile NAX	38. ATTACH PHOTO		
	ylized Corinthian	Double Pile 18. Floor Plan	1		
capital	s. Foundation faced	18. Floor Flan			
	ooth-cut ashlar.	19. Structural Fabric	dee also phot	0 0	
	er of facade is of	brick A.C. B.	0		
	er bond. Center bay ided stairs, up to	20. Decorative Fabric stretcher bondy. [S]	1		
	loor and down to	common bond B. E		- 1	
basemen	t. Recessed entry	21. Roof Form & Material	1-1 (1 1-1)-1	J	
	into bays by fluted			little - Mar 1	
pilasters. Double center door and doors to each side		22. Foundation Material brick	「「「「「「「」」		
have gl	ass panels above.	23. Outbuildings	THE TRACT F		
Large w.	indows in each flan-	L	Poll No. 3		
	y are tri-partite at t level, pseudo-	24. Alterations Additions	0	10	
	an at lower (over)		Picture No. 9 Direction from S, 1		
			39. Prepared by:	- 44	
in 1002	Peoples Bank bought and constructed the	huilding that same	Lori	A. Feldman	
vear. B	ank in use until 196	4. when moved to new	40. Organization		
quarter	s on Main St. Curren	PNK	ADD		
26 61	Major early 20th cen	41. Date 12/83			
central	business district;		3. Staff Review		
	e re-use.				
27 Source of Inform	ation Owan Country	deed records;			

10 an 16 continued:

1. L-50

· E.

11 0

2

story. Stone string course divides stories. Upper windows are 1/1 double-hung with plain stone sills and stone jack arches with keystones. Cornice has dentil trim. Parapet above has "Peoples Bank" flanked by urns in center. West facade is common bond with a brick water table. Windows are 1/1 double-hung with plain stone sills and panels above. Dentil trim cornice and brick parapet continues. Rear facade is the same but no cornice or parapet.

1001.

- - - i of upsi tror. metarile soind y

ralising eating it.

**** **15000 Distance.ext eduction 1.10**10*1 110 situ = otheout 2.20. pt ****** of server 1. of .

ສາຍ ແລະ ເວັດ, ທີ່ເວັດ ແລະ ຄຳແມ່ນ ເວັດ, ອາດີ ເອັດ ບານເຮົາ ໂດຍຊາ ເຮັດ, ກຳເລັດ, ເອັດ, ເອັດ, ເອັດ,

Late 20 Late 20

= triti

in march 1 -20.01

i. b. d

25 continued:

In its early years, the building also housed a number of commercial functions in addition to the Peoples Bank. The post office was located in the building during the early years of the 20th century (per Sanborn maps, 1903-1925); also the telephone exchange office and other offices.

aronitecture bondner ce

> oins sen singterta enter: . c. 1900

andersom Died

-C.C.1

feiner o

S flan wis it Tote !!

Hadden the fish

Sec. 1 1. 12

dist.

ofic: set to initial active logic set to initial active logic set to initial active logic set to initial active acti of model is grid on a second to the second of the second seco

> the date of the second second shirt the set

KENTUCKY HISTORIC RESOURCES INVENTORY

69

	KENTUCKY HISTORIC RESOU	RCES INVENTORY	ONO-49 Site No.
1. Historic Name(s) 106-112 Wes Original Owner	t Bryan Street	28. ADD/County NKADI 29. U.S.G.S. Quadrant	0/0wen 094
L Present Name Yarn Shop/H	lenderson's Income Tax	30. UTM Reference	Lu
3. tocation 106-112 Wes	t Bryan Street	Zone Luit	Easting Northing
4. Owner's Name William and	Josephine Henderson	31. Coordinate Accura	cy [-
5. Owner's Address	n, Owenton, Kentucky 40	359 ³² Prehistoric Site	Object
6. Open to Public 7. Ownershi	p	Historic Site Building 33. National Register D	Other
Yes X No Private P	the second s	deral Central Ow 34, Significance of Eva	enton LLL
8. Site Plan with North Arrow lot 2-13 less than	1 acre		L
7. Thomas Bidg.	10. Date c. 1903 A. [6] 11. Style A. undetermin B. 12. Original Use c commercial	Kentucky Survey	ale
	13. Present Use commercial	36 Historic Theme	hitecture C
W. Bryan	14. Condition good	B Secondary	commerce E
	N 2 stories	37. Endangered	Yes No
^{16. Description} Front facade storefront of plate with glass brick bel flanked by stone pil Entrance to apt. abo right, Second story double-hung windows window is aluminum a Cornice has finials East facade has new but retains plain st and brick segmental Deck at rear added a Interior completely	glass low, lasters. ove is at has new bay sided. at ends. windows tone sills arches. in 1950's. Double Pile 18. Floor Plan 19. Structural Fabric brick A. ICI 20. Decorative Fabric common bond 21. Roof Form & Material flat/unknown 22. Foundation Material brick 23. Outbuildings 24. Alterstions	A. (E) B. (L) B. (L) C. (Roll No. 4) Koll No. 4	16
		Picture No.	om SE, from SW
from plans. 1908 may known of history; b run by Mr. Ball c.	ap shows store being bu p shows grocery. Little est remembered as groce 1915.	ilt else ry 40. Organization	Lori A. Feldman PNKADD
Early 20th	century addition to cen still in active use.	41, Date 42. Revision Dates	12/83 43. Statt Review
27. Source of Information Sanbor Pat Wo	n maps; T.A. Perry; lcott; Josephine Hender	son	

NPS Form 10-900-a (3-82) OMB No. 1024-0018 Exp. 10-31-84

United States Department of the Interior National Park Service

National Register of Historic Places Inventory—Nomination Form

For NPS use only received 7 - 2.5-84 date entered SEP 4 1984

Continuation sheet Item number Page 1 th Multiple Resource Area dnr-11 Thematic Group Owenton Multiple Resource Area Name Owen County, KENTUCKY State aver Date/Signatúre Nomination/Type of Review 1. Central Owenton Historic District Keeper 2.04 . 19 . to the set in the set and Attest -/ trive hevior North Main-North Adams 2. Keeper Historic District Attest Determined OBJECTION Keeper 3. Gibson House DOF/OWNER Substantive Review Attest Cox, L. O., House 4. Keeper Substantive Review Attest 1 August 1. 18 Ford House 5. Keeper Rentowal Frank or Attest Keeper Second As West 6. Lindsey, William, House 17 to at Fard Has Attest heeper 7. McKay House a 1 54. - 1 - 1 Attest Settle, E. E., House Keeper 8. Tational in the a detal Registers Attest Keeper 9. Attest Keeper 10.

Attest

UNITED STATES DEPARTMENT OF THE INTERIOR NATIONAL PARK SERVICE

NATIONAL REGISTER OF HISTORIC PLACES EVALUATION/RETURN SHEET

	toric District (Owenton		
MRA)			"" O E 1004
Owen County			Working No. JUL 2 5 1984
KENTUCKY			Fed Beg Date: 12.0.85 1
			Date Due: 8/23/84 - 9/8/84
		Entored in th	Action: ACCEPT 9-9-84
resubmission		National Hog	RETURN
nomination by person of	or local government	NECTODER DOG	REJECT
owner objection			Federal Agency:
appeal			•
	sample request	appeal	□ NR decision
Reviewer's comments:			
			Recom./Criteria
			Reviewer
			Discipline
			Date
			see continuation sheet
Nomination returned for: .	technical corrections cited be substantive reasons discussed		
1. Name			
2. Location			
3. Classification			
Category	Ownership Public Acquisition	Status Accessible	Present Use
4. Owner of Property			
5. Location of Legal Descr	iption		
6. Representation in Existi	ng Surveys		
Has this property been dete	ermined eligible? 🗌 yes	🗆 no	
7. Description			
Condition		eck one	Check one
- excellent		unaltered	original site
good	🗌 ruins	altered	moved date
🗖 fair	unexposed		
Describe the present and or	iginal (if known) physical appearan	ice	
summary paragraph			
completeness			
Clarity			
alterations/integrity			
dates			
boundary selection			

8. Significance

Period Areas of Significance-Check and justify below

Specific dates Builder/Architect Statement of Significance (in one paragraph)

summary paragraph
completeness 2 5 JUL
clarity
applicable criteria
justification of areas checked
relating significance to the resource
context
relationship of integrity to significance
justification of exception
other

<u>Compress Oriention, Distortus District (Oriention)</u> 1<u>11.13</u> Disen: County Disen: County District Of The Y

9. Major Bibliographical References

10. Geographical Data

Acreage of nominated property _____ Quadrangle name _____ UTM References

Verbal boundary description and justification

11. Form Prepared By

12. State Historic Preservation Officer Certification

The evaluated significance of this property within the state is:

date

n	ati	01	nal
	u		141

state local

State Historic Preservation Officer signature

13. Other

Maps

PhotographsOther

Questions concerning this nomination may be directed to ____

Signed_

_ Date __

_____ Phone: ____























Please refer to the map in the Multiple Property Cover Sheet for this property

Multiple Property Cover Sheet Reference Number: 64000248