National Register of Historic Places Inventory—Nomination Form

See instructions in How to Complete National Register Forms
Type all entries—complete applicable sections

For NPS use only
received DEC 3 0 1988
date entered

MN 2 9 1987

1. Nam	e			
historic Immac	ulate Conception Cat	holic Church and Cer	netery	
and or common	Stepstone Church			
2. Loca	ation			
street & number	Stepstone Road, Pe	ndleton County		n/a not for publication
city, town		_x_ vicinity of Peac	ch Grove	
state Kentuck	y code	county	Pendleton	code 19/
3. Clas	sification			
Category district _X_ building(s) structure site object	Ownership public private both Public Acquisition n/a in process n/a being considered	Status occupied unoccupied work in progress Accessible yes: restricted yes: unrestricted no	Present Use agriculture commercial educational entertainment government industrial military	museum park private residence religious scientific transportation other:
name Most Re	verend William A. Hu	ghes, Bishop of the	Diocese of Covi	ngton
street & number	1140 Madison Ave.			1.0-7.1
city, town	ington	vicinity of	State	e Kentucky
5. Loca	ation of Lega	I Descriptio	n	
courthouse, regis	stry of deeds, etc. Pendle	ton County Courthou	se	
street & number	Highway 27			
city, town Fal	mouth		state	e Kentucky
6. Repi	resentation i	n Existing S	urveys	
title Survey o	of Historic Sites in	Kentucky has this prope	erty been determined	eligible? yes _X _n
date 1978-19	79		federal _X s	tate county loca
depository for su	rvey records Kentucky	Heritage Council		
city, town Fran	nkfort		state	e Kentucky

7. Description

Condition excellent	deteriorated	Check one unaltered	Check one X original site	
good	ruins	X altered	moved date n/a	
X fair	unexposed			

Describe the present and original (if known) physical appearance

Section 7a. Summary.

Virtually unaltered since construction, the Immaculate Conception Catholic Church presents a rare example of a mid-nineteenth century rural house of worship. The interior of the small, vernacular frame church retains its original handmade furnishings, and is embellished with stenciling, frescoes, and wood graining. The well-preserved adjacent Cemetery includes the graves of parishioners buried there from the 1860's to 1971.

Section 7b. Description.

The Immaculate Conception Church is located in an isolated rural valley in northern Pendleton Co., Kentucky, near the Ohio River. The church and its adjacent cemetery are sited on a rectangular three-acre sloping lot on the east side of Stepstone Road, which runs parallel to Stepstone Creek. The church property is defined on the west by a stone wall facing Stepstone Road; an old fence marks the north, south, and east boundaries of the property, which is surrounded by woods. (See photos 1, 6, 7, and 8.) Within the nominated boundary are the church building, the cemetery, and one contributing outbuilding; an old outhouse.

The church building, built in 1861, is a small, one-story clapboard structure of vernacular design. Its structural fabric consists of log joists and rough-cut boards. The building rests on a raised fieldstone foundation, and has a steeply-pitched, front-gabled roof of corrugated metal. (Photos 1, 4.) A wrought-iron staircase of simple design leads to the main doorway, which features a pair of paneled wooden doors without glazing or elaboration. (Photo 2.) The church's facade is surmounted by a rectangular wooden cupola with louvered vent, and crowned by an iron ball and cross. (Photo 3.) A secondary entrance is housed in a small one-story addition on the south elevation. (Photo 5.) Window treatment consists of four regularly-spaced bays on the north and south elevations. All feature multi-pane, double-hung sash windows with original clear glass. (Photo 4.)

The interior of the church follows a modified nave plan. A narrow central aisle, flanked by two sets of handmade pews, faces the main altar. This altar rests on a slightly raised dias and is surrounded by a Communion rail, in the manner of Catholic churches built according to old liturgical practices in use before the Second Vatican Council of the 1960's. Secondary altars, dedicated to the Virgin Mary and Saint Joseph, are located on either side. (Photos 14, 15.) A choir loft extends across the rear of the sanctuary.

The walls and ceiling of the church are finished in smooth plaster that, although faded, appears to have originally been tinted or glazed. (According to long-time parishioners, the church's ceiling was originally open to the rafters but was lowered at an undetermined date.) A plaster wainscot extends to just below the windows and is tinted in a darker, contrasting shade. (Photo 14.) Flooring is of simple pine planks and is covered for the most part in 1920's-vintage linoleum rugs. The Stations of the Cross are depicted on small wooden plaques, arrayed around the perimeter of the room.

The interior of the Immaculate Conception Church contains a wealth of decorative

National Register of Historic Places Inventory—Nomination Form

Immaculate Conception Church and Cemtery
Continuation sheet

Pendleton Co., KY

Item number



Page 2

embellishment. The coffered ceiling and wall dadoes feature polychrome stenciling of stylized design. (Photo 16.) Large frescoes of seraphim flank the main altar. (Photo 14.) Small cartouches with the legends "AM" (Ave Maria) and "SJ" (Saint Joseph) are centered over the side altars. Pews, interior doors and woodwork are grained to resemble oak.

The main altar of the church is hand-carved and of elaborate design. In contrast to the muted palette of the rest of the sanctuary, the altar is painted white with gilt accents. It is adorned with small quatrefoils, colonnettes and scrolls, and is surmounted by a cross. Its most unique feature is its revolving tabernacle, which can be turned to reveal one of three different settings. The most ornate of these features a gilt triptych embellished with figures of the wheat and grapes; emblems of the Holy Sacrifice of the Mass. (Photo 15.)

The church's original organ remains in place in the choir loft. It was built by the J. Estey Co. of Brattleboro, Vermont, and is of ornately-carved walnut in the Renaissance Revival style. Since mice long ago gnawed through its bellows, it is no longer used. (Photo 17.)

The small anteroom located on the south elevation includes built-in storage cupboards and a tiny confessional. Its walls are lined with tongue-in-groove wooden paneling; all furnishings are handmade. Stored in the anteroom are all the church's original altar linens and vestments, as well as old censers, statues, and Missals printed in German. (Photo 18.)

The Immaculate Conception Cemetery is located on the steep hillside directly behind the church. It includes the graves of parishioners dating from the 1860's to 1971. (Photos 9, 10.) Although most graves are marked by flat stone markers of simple design, two elaborate monuments commemorate daughters who died young. The grave of Anna Maria E. Rust (1886-1908) is a rectangular limestone pillar surmounted by a kneeling angel, gazing heavenward. (Photo 11.) Emma, the two-month old infant daughter of Mathous and Emma Schmidt (June 6, 1900-August 7, 1900), is commemorated by a tapered shaft of polished granite. (Photo 12.) Unlike most old graveyards in Northern Kentucky, the Immaculate Conception Cemetery has been well-maintained and has been little troubled by vandalism.

Alterations to the Immaculate Conception Church have been minimal. As stated previously, the small south anteroom appears to have been added shortly after the building's completion. The steeple was shortened at an undetermined date; it originally was ten feet higher. Minor masonry repairs have also been attempted. A sag in the foundation's northwest corner was repaired with concrete blocks. A concrete skim coat was rather inexpertly applied over the stone retaining wall along Stepstone Road. In addition, a door on the rear (east) elevation has been boarded over. (See photos 1, 8, 7.)

The structural fabric of the church building has remained intact, since no modern utilities (electricity, central heat, or plumbing) have been introduced. Furthermore, its wood siding has remained in remarkably good condition. This fine state of preservation is

8. Significance

Period	Areas of Significance—C archeology-prehistoric archeology-historic agriculture X architecture art commerce communications		landscape architecture law literature military music philosophy politics/government	religion science sculpture social/ humanitarian theater transportation other (specify)
Specific dates	1860 - 1910	Builder Architect Mich	nael:Faulhaber	

Statement of Significance (in one paragraph)

Section 8a. Significance.

The Immaculate Conception Church, built in 1860, is one of the oldest churches in Northern Kentucky. More significantly, is the only Catholic house of worship in the area to escape major alterations due to the liturgical changes enacted by the Second Vatican Council in the 1960's. Its adjacent cemetery, also included in the nomination, is one of the area's best-preserved small burial grounds, and has been spared much of the vandalism and damage that have troubled other cemeteries of its type. The Immaculate Conception Church was designated a Kentucky Landmark in 1986. Its period of significance extends from 1860 to 1910, when it ceased to be actively used.

Section 8b. History.

The history of the Immaculate Conception Church, a German Catholic parish, dates to the pre-Civil War era. The small community known as "Stepstone," named for the valley of the Stepstone Creek, was one of the early German Catholic settlements in the northern Pendleton-Campbell county area, near the Ohio River. At an undetermined date prior to the Civil War (probably in the mid-1850's) a boatload of German immigrants from Cincinnati arrived at Stepstone to farm. The area's rich farmland, reputed to be good for viniculture, and proximity to a steamboat landing (at the mouth of Stepstone Creek) made this location a desirable one for settlement.

In 1858 Rev. Leonard Spitzelberger, a priest from the predominantly German settlement of Twelve Mile in Campbell County, began to offer Mass once a month to the eight Catholic families of Stepstone. A year later, the community decided to build its own church. Three acres of land on Stepstone Road, parallel to the creek, were donated by parishioner Michael Faulhaber, whose farmstead still stands nearby. Since Faulhaber was a carpenter, he also offered to supervise construction of the church. Work on the Church of the Immaculate Conception was begun in January of 1860, and was completed by October of that year. A one-room log school was also constructed nearby, and a small cemetery established on the steep hill behind. The new church was dedicated on October 21st.

The small congregation gradually grew in size, and eventually came to number 25 families. Cemetery records indicate that the vast majority of parishioners continued to be of German extraction, with such surnames as Rust, Borgerding, Dittleberger, etc. recurring. A very small number of Irish families were also included in its membership, with names like Crowley, Rooney, and Garvey.

After the turn of the century, church membership began to dwindle. The school building, no longer needed, was town down. Eventually the Immaculate Conception became a mission of Saints Peter and Paul Church at nearby Gubser's Mill.

For the past three-quarters of a century, the Immaculate Conception church has been

9. Major Bibliographical References


See continuation sheet

10. Geographica	al Data		
Acreage of nominated property Quadrangle nameButler UTM References	3		Quadrangle scale 1:24000
A 1, 6 7 3,7 4,4 10 4,3 Zone Easting Northi	Q 2 41810	Zone Eas	sting Northing
	111	D	
3 1 1 1 1 1 1 1 1 1		H	
Verbal boundary description and See continuation sheet			
ist all states and counties for p	code	county n/a	y boundaries code
state n/a		7.5.7.	100
11. Form Prepai	code	county	code
treet & number 236 East Fourt Newport	ch Street	date telepho	May, 1986 one (606) 291-1242 Kentucky
	ic Pres		ficer Certification
The evaluated significance of this pro			
As the designated State Historic Pres 665), I hereby nominate this property	for inclusion in	the National Register and	Preservation Act of 1966 (Public Law 89
according to the criteria and procedu	_	the National Park Service.	
according to the criteria and procedu	gnature	the National Park Service.	
State Historic Preservation Officer significant State Historic Preservation Officer significant State Historic Preservation For NPS use only I hereby certify that this proper the large of the property of th	on Officer	the National Park Service.	
State Historic Preservation Officer significant State Historic Preservation For NPS use only	on Officer	the National Park Service.	date December 23, 1986

National Register of Historic Places Inventory—Nomination Form

Immaculate Conception Church & Cemetery Continuation sheet Pendleton Co., KY

Item number 7, 9



Page 3, 1

due in part to the church's protected site, sheltered from the prevailing west winds by a steep hill. Careful attention by descendants of the small congregation has also preserved the building for the past 125 years.

REFERENCES

Inventory of Immaculate Conception Cemetery (unpublished). Compiled by Kenneth A. Reis, Campbell County Historical Center, no date. Available at Campbell County Historical Center, Grant's Lick, Kentucky.

Kentucky Historic Resources Inventory Form, Immaculate Conception Church. Prepared by Kenneth A. Reis, December 1985. Available at Kentucky Heritage Council, Frankfort.

Ryan, Father Joseph. HISTORY OF THE DIOCESE OF COVINGTON. Covington, Kentucky: Diocese of Covington, 1954.


Interview with Mr. Clarence Record of Peach Grove, Kentucky, historian of the Immaculate Conception parish, March 22, 1986.

Lake, D. J. ATLAS OF PENDLETON COUNTY. Philadelphia: D. J. Lake and Co., 1883.

National Register of Historic Places Inventory—Nomination Form

Immaculate Conception Church & Cemetery Continuation sheet Pendleton Co., KY

Item number 8, 10



Page 2. 1

maintained by descendants of the original parishioners, with help from the Catholic Order of Foresters and Saints Peter and Paul Parish. Mr. and Mrs. Clarence Record, descendants of Michael Faulhaber, have served as its custodians and unofficial historians. A priest visits the old church and cemetery for a benediction each year on the third Sunday of October; the anniversary of their dedication.

BOUNDARY DESCRIPTION OF THE IMMACULATE CONCEPTION CATHOLIC CHURCH AND CEMETERY

Beginning at a point in the east line of Stepstone Road, at its point of intersection with a fence that marks the north line of the church property;

then proceeding east, at right angles to Stepstone Road, along said north fence line to its northeast corner, this being its point of intersection with the east fence line of the property;

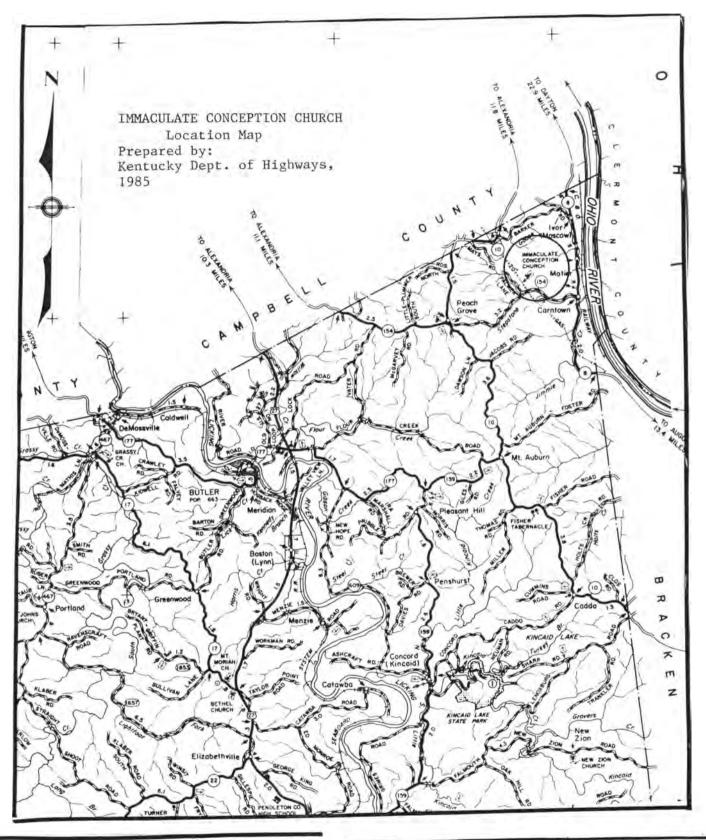
then proceeding south, parallel to Stepstone Road, along said east fence line, to its point of intersection with the south fence line of the church property;

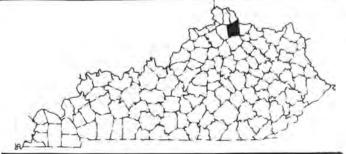
then proceeding west along said south fence line, at right angles to Stepstone Road, to the point of intersection of said line with the west fence line of the church property (this line being marked by a stone retaining wall, and running parallel with the east line of Stepstone Road);

then proceeding north along said west line to the place of beginning.

This boundary was drawn to include the property associated with the church since its founding in 1860. The lot, rectangular in shape, includes three acres. Included within this boundary are the church building, the cemetery, and one contributing outbuilding.

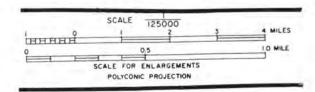
The nominated area includes two contributing buildings and one contributing site.



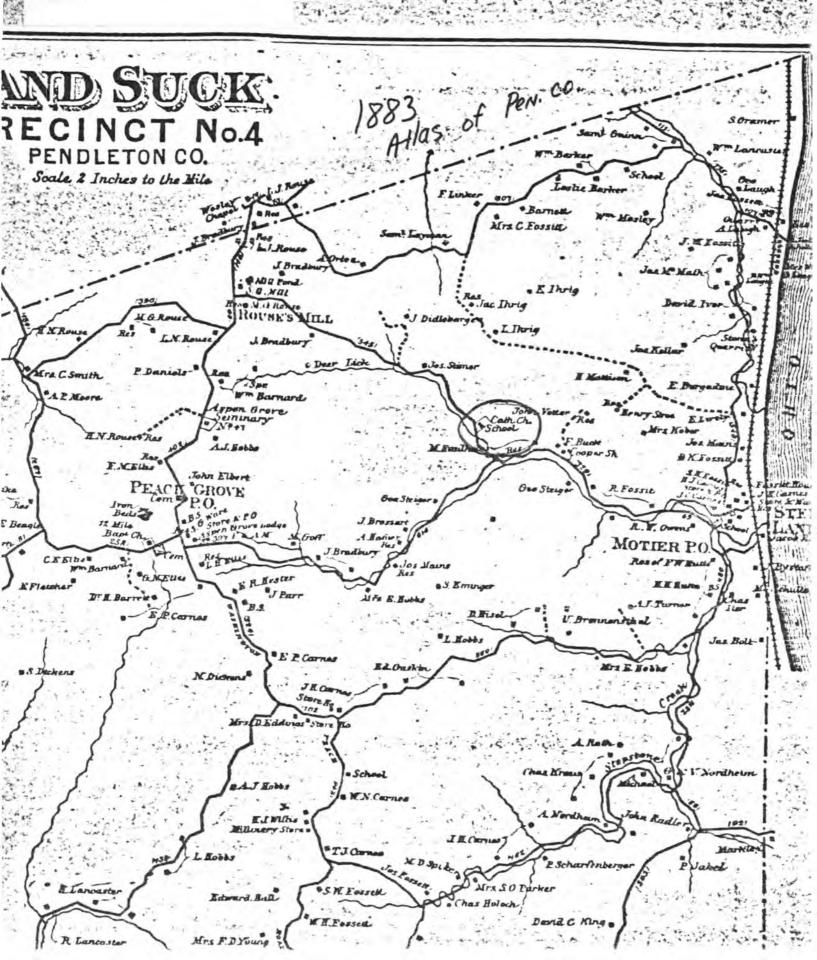


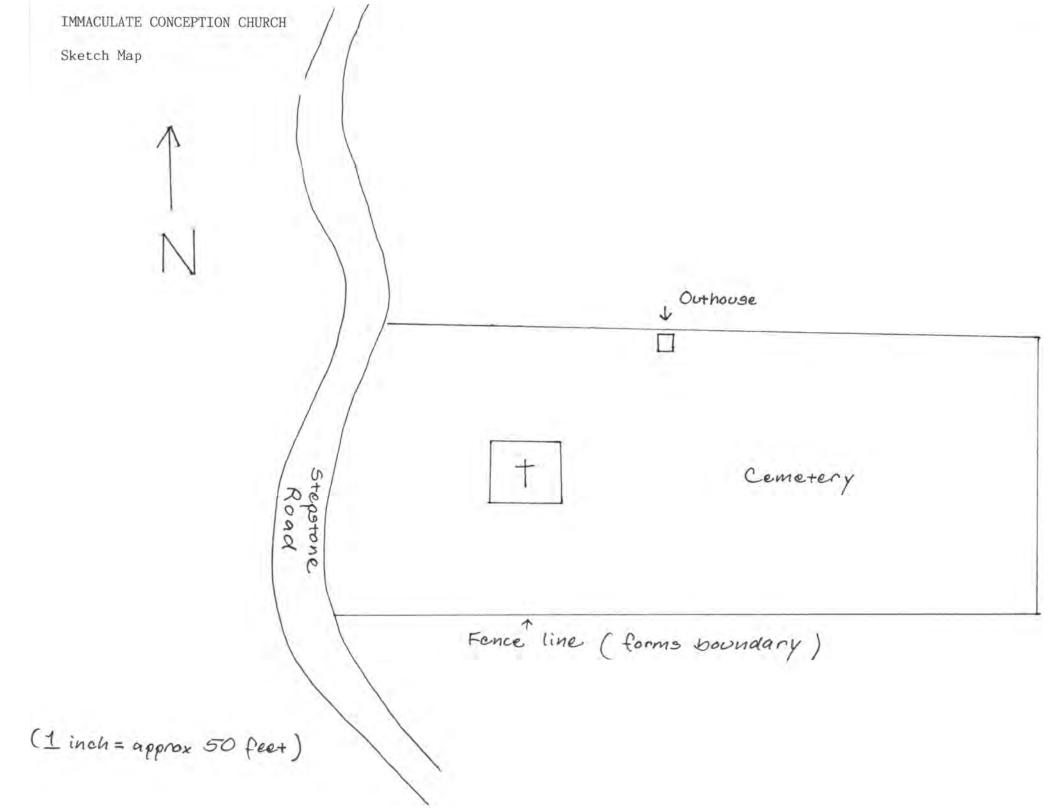
GENERAL HIGHWAY MAP PENDLETON COUNTY

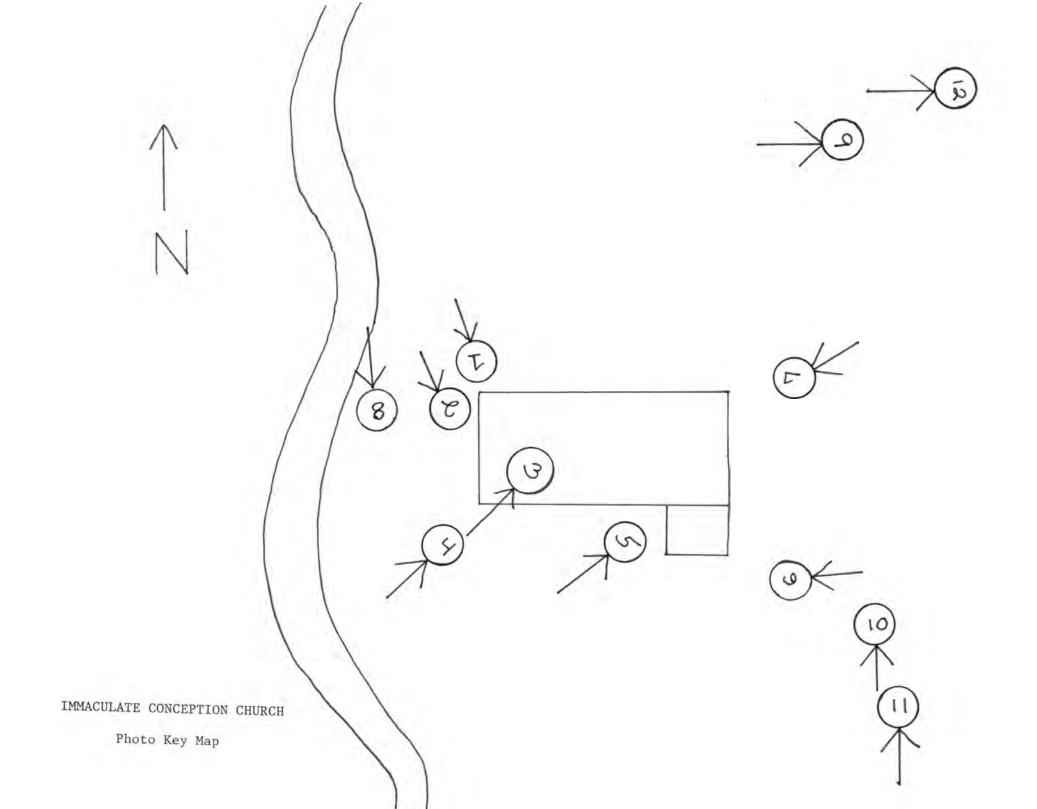
KENTUCKY



4 The Control of the







WASO Form - 177 ("R" June 1984)

UNITED STATES DEPARTMENT OF THE INTERIOR NATIONAL PARK SERVICE

NATIONAL REGISTER OF HISTORIC PLACES EVALUATION/RETURN SHEET

Immaculate Cond	ception Catholic Church an	d		
Cemetery				
Pendleton Count	У_		Working No. DEC 30 1986	
KENTUCKY			Fed. Reg. Date: 2/2/8	3/
			Date Due: 1/29/87	413/87
			ACCEPT	29-87
resubmission		Mattonal Res		
nomination by perso	on or local government		REJECT	
owner objection			Federal Agency:	
appeal appeal				
Substantive Review:	sample request	appeal	☐ NR decision	
Reviewer's comments:				
			Recom./Criteria	
			Reviewer	
			Discipline	
			Date	
			see continuation sheet	
Nomination returned for	:technical corrections citedsubstantive reasons discuss			
1. Name				
2. Location				
3. Classification				
Category	Ownership Public Acquisition	Status Accessible	Present Use	
4. Owner of Property				
5. Location of Legal Des	scription			
6. Representation in Exi	isting Surveys			-
Has this property been d	etermined eligible?	□ no		
7. Description				
Condition		Check one	Check one	
excellent	deteriorated	unaltered	original site	
good	ruins	altered	moved date	
fair	unexposed			
Describe the present and	original (if known) physical appea	rance		
summary paragraph				
completeness				
clarity				
☐ alterations/integrity				
dates				
boundary selection				

8. Significance	
Period Areas of Significance—Check and justify below	
Specific dates Builder/Architect Statement of Significance (in one paragraph)	
summary paragraph	1-4-1
completeness clarity applicable criteria justification of areas checked relating significance to the resource context relationship of integrity to significance justification of exception other	
9. Major Bibliographical References 10. Geographical Data	
Acreage of nominated property Quadrangle name UTM References	sam.
Verbal boundary description and justification	
11. Form Prepared By	
12. State Historic Preservation Officer Certification The evaluated significance of this property within the state is:nationalstatelocal State Historic Preservation Officer signature	
title date	
13. Other	
☐ Maps ☐ Photographs ☐ Other	
Questions concerning this nomination may be directed to	
Signed	Dhann



























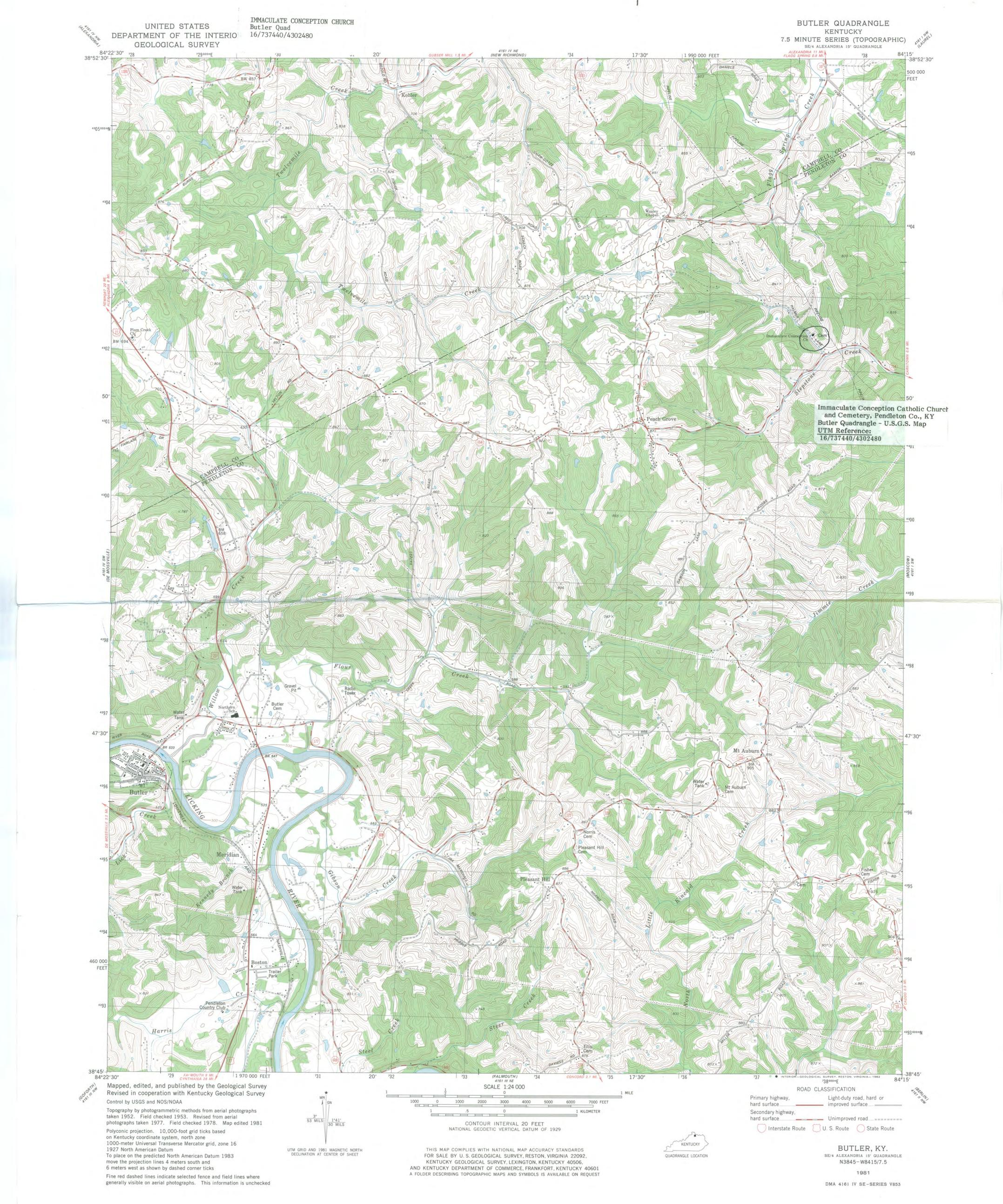












WAIVER





MAY 0 1986

HERITAGE COUNCIL

Mr. David L. Morgan, Director Kentucky Heritage Council and State Historic Preservation Officer 12th Floor, Capital Plaza Tower Frankfort, Kentucky 40601

Dear Mr. Morgan:

This will confirm that I am fully aware of the effects of listing a property in the National Register of Historic Places. I recognize that, under the National Historic Preservation Act, I am entitled to object to the proposed listing of my property by a notarized, written statement. If I am the sole owner and I object, my property will not be listed. If there are multiple owners of this property and a majority of the owners object, the property will not be listed.

Following is the name and address of my property.

City	State	Zip
Pendleton County	, KY	
	Street	
Stepstone Road		
His	toric Name of Proper	ty
	eption Catholic	

I hereby waive my right to object to the proposed listing and notify you that I request that my property be listed in the National Register at the earliest possible date.

Sincerely,

Most Rev. William A. Hughes, Bishop
Diocese of Covington

When S Name

1140 Madison Avenue P. O. Box 192

Mailing Address

Covington, KY 41012
City State Zip



KENTUCKY HERITAGE COUNCIL The State Historic Preservation Office

December 23, 1986

Mr. Jerry Rogers, Keeper National Register of Historic Places National Park Service U.S. Department of the Interior 1100 L Street, N.W. Washington, D. C. 20240

Dear Mr. Rogers:

The following nomination to the National Register of Historic Places was approved at the state level by the Kentucky Historic Preservation Review Board on June 3, 1986. As State Historic Preservation Officer, I recommend it be entered in the National Register.

Name & Location of Site

Immaculate Conception Catholic Church & Cemetery Stepstone Road, Pendleton County, Kentucky

Your early consideration of this nomination will be appreciated.

Sincerely,

David L. Morgan, Director

Kentucky Heritage Council and

State Historic Preservation Officer

DLM:JR/bsc

Enclosures

ort